

RICHLAND COUNTY TRANSPORTATION PENNY PROGRAM

Monthly Progress Report



<u>Polo Rd. SUP</u> Concrete Installation



<u>Innovista – Greene St. II</u> Bridge Column Installation



Harrison Rd. Sidewalk Curb Installation



TABLE OF CONTENTS

PROGRAM OVERVIEW	
PROGRAM MANAGEMENT SUMMARY	4
PROGRAM FINANCIAL SUMMARY	6
ATLAS ROAD WIDENING	
272 BLUFF ROAD PHASE 2 IMPROVEMENT	9
BLYTHEWOOD ROAD WIDENING (SYRUP MILL ROAD TO I-77)	10
BLYTHEWOOD ROAD AREA IMPROVEMENTS	11
BROAD RIVER RD. WIDENING	12
CLEMSON RD. WIDENING	13
HARDSCRABBLE RD. WIDENING	14
LEESBURG RD. WIDENING	15
LOWER RICHLAND BLVD. WIDENING	16
N. MAIN ST. WIDENING	17
PINEVIEW RD. WIDENING	18
POLO RD. WIDENING	
SHOP RD. WIDENING	20
SPEARS CREEK CHURCH RD. WIDENING	21
BULL ST. AND ELMWOOD AVE. INTERSECTION	22
CLEMSON RD. ABD SPARKLEBERRY LN. INTERSECTION	23
GARNERS FERRY RD. AND HARMON RD. INTERSECTION	24
NORTH SPRINGS RD. AND HARRINGTON RD. INTERSECTION	
SCREAMING EAGLE RD. AND PERCIVAL RD. INTERSECTION	
SHOP RD. EXTENSION PHASE 2	
INNOVISTA – GREENE ST. PHASE 2	
BROAD RIVER CORRIDOR NIP	
BROAD RIVER RD. NIP	
CANDLEWOOD NIP	
CRANE CREEK NIP	
DECKER\WOODFIELD NIP	
SERN NIP	
TRENHOLM ACRES\NEWCASTLE NIP	
COLUMBIA MALL GREENWAY	
CRANE CREEK GREENWAY	
GILLS CREEK GREENWAY	
POLO RD\WINDSOR LAKE GREENWAY	
SMITH\ROCKY BRANCH GREENWAY	
THREE RIVERS GREENWAY	
ALPINE RD. SIDEWALK (TWO NOTCH RD TO PERCIVAL RD)	
HARRISON RD. SIDEWALK (TWO NOTCH RD TO FERCIVAL RD)	
PERCIVAL RD. SIDEWALK (FOREST DR TO DECKER BLVD)	
POLO RD. SIDEWALK (FOREST DK TO DECKER BLVD)	
SIDEWALK PACKAGE S-6 SCHOOL HOUSE RD\MAGNOLIA ST	
SIDEWALK PACKAGE S-0 SCHOOL HOUSE RD (MAGNOLIA ST	
SIDEWALK PACKAGE 3-10 CLEWSON RD. PH. 1 SIDEWALK	
SUNSET DR. SIDEWALK (ELMHURST RD TO RIVER DR)	
BIKEWAY PROGRAM – ROAD DIETS	
BIKEWAY PROGRAM – ROAD DIETS	
BIKEWAY PROGRAM - RESTRIPING	
BIREWAY PROGRAM – SHARED USE PATHS PEDESTRIAN IMPROVEMENT PROJECTS - Project 767	
•	
DIRT ROAD PAVING PACKAGE "G" - Project 588	
DIRT ROAD PAVING PACKAGE "H" - Project 719	
DIRT ROAD PAVING PACKAGE "I" - Project 747	
DIRT ROAD PAVING PACKAGE "J" - Project 771	
DIRT ROAD PAVING PACKAGE "K" - Project 788	
DIRT ROAD PAVING PROJECTS YEARS 1 & 2 - Project 331	60

DIRT ROAD PAVING PROJECTS YEARS 3 & 4 - Project 417	61
RESURFACING PACKAGE "P" - Project 765	62
RESURFACING PACKAGE "Q" - Project 770	63
TRANSPORTATION IMPROVEMENT CONTRACT 1 - Project 658	64
RESURFACING PACKAGE "R" - Project 783	65
COMPLETED PROJECTS	
RIGHT-OF-WAY ACQUISITION SUMMARY	81
UTILITY SUMMARY (active projects)	
CONSTRUCTION PROCUREMENT SUMMARY	

PROGRAM OVERVIEW

MILESTONES	DATE
Referendum approving sales tax approved by voters	6-Nov-12
Transportation Penny Advisory Committee (TPAC) appointed by Council	9-Apr-13
Sales tax collections begin	1-May-13
Cooperative Intergovernmental Agreement (IGA) between County and SCDOT approved	7-Feb-14
Program Development Team Notice of Intent to Award issued	2-Jul-14
Richland Penny Office established	11-Aug-14
Project rankings approved by Council	7-Oct-14
Program Development Team full contract approved	3-Nov-14
2015 CTIP approved by County Council	9-Dec-14
Dirt road paving LNTP	23-Dec-14
"State of the Penny" for CY 2014 address by TPAC presented to public	26-Jan-15
Five On-Call Engineering Teams (OETs) under contract	2-Mar-15
Contract and service agreement process and procedure for OETs approved by Council	21-Apr-15
Richland Penny Program releases 2015 Annual Report	27-Jan-16
2016 CTIP approved by County Council	15-Mar-16
Richland County Council votes to transition program in-house	5-Mar-19
Program Development Team's joint venture contract ends	3-Nov-19
Penny Program is fully managed by Richland County staff	4-Nov-19

PROGRAM MANAGEMENT SUMMARY

Program Planning and Project Development:

On March 5, 2019, Richland County Council voted to permit staff to begin the implementation of its transition of the Penny Program in-house. The Program Development Team's Joint Venture contract ended Nov. 3, 2019. Effective Nov. 4, 2019, Richland County Transportation staff has assumed full management of the program. This includes individual project management, Right-Of-Way (ROW), Utility Coordination and coordinating with stakeholders to ensure an inclusive approach to the planning and development of Richland Penny projects. These stakeholders include community leaders, other government entities, and special-interest groups and organizations. The team is currently coordinating on active projects with the following: Central Midlands Transit (COMET), the River Alliance, the University of South Carolina, the Gills Creek Watershed Association, the City of Columbia, Sustainable Midland, Town of Blythewood, and the South Carolina Department of Transportation (SCDOT).

Pre-Construction:

On May 5th Council approved to move forward with staff-recommended descopes to bring the program back within its referendum amounts. Design continues on the following projects:

- Widenings: Blythewood area improvements
- Intersections: Bull\Elmwood
- Neighborhood Improvements: Crane Creek and Decker Boulevard/Woodfield Park
- Special: None
- **Greenways:** Gills Creek
- Sidewalks: Alpine Road
- Dirt Roads: On hold until the results of years 1-2 road consent\denial reviews are presented to Council

Right-of-Way:

The Bull\Elmwood Intersection project requires one final ROW to be obtained before the project can begin. Blythewood Road Widening project requires several ROWs to be obtained.

Review of Right of Way obtained for the Atlas Road Widening is underway to confirm remaining requirements.

Procurement:

Greene St. Ph. II – CE&I services were approved for award to Parrish & Partners Greene St. Ph. II – Materials Testing services were approved for award to S&ME N. Main St. Widening – CE&I services were approved for award to OLH, Inc. Clemson Rd. Widening – CE&I services were approved for award to Michael Baker

Construction:

Construction continues on the following projects:

- 1. Clemson Road Widening
- 2. Southeast Richland Neighborhood Improvements (SERN)
- 3. Dirt Road Paving Package "I" (7 roads)
- 4. Dirt Road Package "J" (6 roads)
- 5. Three Rivers Greenway
- 6. North Main Street Widening
- 7. Hardscrabble Road Widening
- 8. Dirt Road Paving Package "G" (Della Mae Road, La Brew Drive and London Avenue)
- 9. Dirt Road Paving Package "H" (S. Hask Jacobs Road, Sara Matthews Road, W. Miriam Ave, Net Dean Road, Ashbury St., Minger Road)
- 10. Sidewalk Package "S6" (Magnolia Street and School House Road)
- 11. Resurfacing Package "P" (80 roads)
- 12. Candlewood Neighborhood Improvements Phase 3
- 13. Polo Rd. SUP
- 14. Harrison Rd. Sidewalk Project
- 15. Innovista Greene St. Ph. II
- 16. N. Springs\Harrington Intersection

Financial Management:

A bonding model was received from the County financial advisors in July 2019. Based on the data provided, the PDT finalized the draft 2019 CTIP and quarterly financial cost estimates, cash flow plans and expenditure summaries and submitted to the County in August 2019.

A partial payback bonding model was developed between County Staff and the County financial advisors in the Fall of 2019. The partial payback option was approved by County Council and a Bond Anticipation Note (BAN) was sold by the County in the amount of \$125,000,000 in February 2020. \$55,250,000 of the BAN was used to pay back the previous BAN and interest. The remaining money is available for program costs.

10109 2020

PROGRAM FINANCIAL SUMMARY

REVENUES	PREVIOUS PERIOD	CURRENT PERIOD	TO DATE
Federal Funds	\$13,162,981.96	\$0.00	\$13,162,981.96
State Funds	\$98,850.00	\$0.00	\$98,850.00
Sales Tax Collections	\$426,979,140.83	\$0.00	\$426,979,140.83
Other Sources	\$6,002,005.15	\$0.00	\$6,002,005.15
Interest Earned	\$3,693,377.50	\$0.00	\$3,693,377.50
Total Revenue	\$449,936,355.44	\$0	\$449,936,355.44
EXPENSES	PREVIOUS PERIOD	CURRENT PERIOD	TO DATE
CMRTA (COMET)	\$119,691,252.35	\$0.00	\$119,691,252.35
Mitigation Bank	\$15,367,796.42	\$0.00	\$15,367,796.42
Bond Debt Service	\$3,363,042.05	\$0.00	\$3,363,042.05
County Transportation (Admin and	\$4,136,462.98	\$97,733.04	\$4,234,196.02
Operations)			
County OSBO / SLBE (Static)	\$990,992.97	\$0.00	\$990,992.97
PDT LNTP (Static)	\$2,168,175.75	\$0.00	\$2,168,175.75
PDT Operations (Static)	\$5,498,473.47	\$0.00	\$5,498,473.47
Dirt Road Paving Management (Static)	\$3,784,959.96	\$0.00	\$3,784,959.96
Planning and Delivery	\$23,574,066.83	\$65,985.55	\$23,640,052.38
Design	\$51,159,110.15	\$88,579.87	\$51,247,690.02
Right-of-Way	\$10,123,032.09	\$0.00	\$10,123,032.09
Utilities	\$21,794,185.56	\$0.00	\$21,794,185.56
Construction	\$156,305,843.37	\$3,607,489.31	\$159,913,332.68
Total Expenses	\$417,957,393.95	\$3,859,787.77	\$421,817,181.72

MONTHLY PROGRESS REPORT

ATLAS ROAD WIDENING

Project 271 | Districts 10, 11

SCOPE

The revised descope recommends a widening Atlas Rd from 2 lanes to 5 lanes between Shop Rd. and Garners Ferry Rd. and to include pedestrian improvements only between Bluff rd. and Shop Rd.



ACTIVITY NAME	2015	2016	2017	2018	2019	2020	2021	2022
Design								
Right of Way								
Utilities								
Construction								

COST STATUS

PHASE	*2020 Q2 ESTIMATE	EXPENDED TO DATE
Personnel	\$939,781.51	\$986,193.52
Design	\$2,301,635.53	\$1,721,607.47
Right of Way	\$3,209,443.88	\$3,138,100.14
Construction	\$30,104,362.60	\$0

PUBLIC STATUS – ROW acquisition needs to be verified. The NS and CSX construction agreements are executed. Final relocation plans were submitted to the City. Fee negotiations are underway with the OET to update the construction plans to the new scope.

 Activities since last period: Began fee negotiation with OET, OET was asked to update design scope to cover the Councilapproved descope.
 Activities for next period: Finalize OET fee, update plans, and submit to SCDOT

Issues and resolutions: Verify all necessary ROW has been obtained

272 BLUFF ROAD PHASE 2 IMPROVEMENT

Project 272 | District 10

SCOPE

The proposed descope for this project includes installing a traffic signal at Bluff\Bluff Industrial, perform intersection improvements as needed, and then resurface the road.

SCDOT PIN: P028861

Project Length: 2.00 Mi

District: 10

PM: Kim Toney

Design: Parrish & Partners, LLC



SCHEDULE

ACTIVITY NAME	2015	2016	2017	2018	2019	2020	2021	2022
Design								
Right of Way								
Utilities								
Construction								

COST STATUS

PHASE	*2029 Q2 ESTIMATE	EXPENDED TO DATE
Personnel	\$192,573.71	\$181,976.11
Design	\$2,098,652.45	\$1,426,194.71
Right of Way	\$518,760.00	\$4,500.00
Construction	\$1,302,926.29	\$0

PUBLIC STATUS

Activities since last period:	
Activities for next period:	Reach out to OET to finalize design
Issues and resolutions:	None

BLYTHEWOOD ROAD WIDENING (SYRUP MILL ROAD TO I-77)

Project 273 | District 2

SCOPE

The proposed scope recommends a 5-lane (4 travel lanes with a center turn lane) improvement from I-77 west to Syrup Mill Road. Provisions for bicycle and pedestrian accommodation are proposed through construction of offset, shared-use paths. This project also includes a double-lane roundabout at the intersection of Community Road and Cobblestone.

SCDOT PIN: P030152 Project Length: 0.80 Mi District: 02

PM: Mohammed Al-Tofan

Design: Parrish & Partners, LLC



SCHEDULE

ACTIVITY NAME	2017	2018	2019	2020	2021	2022
Design						
Right of Way						
Utilities						
Construction						

COST STATUS

PHASE	*2020 Q2 ESTIMATE	EXPENDED TO DATE
Personnel	\$316,630.32	\$236,731.23
Design	\$969,419.36	\$841,085.44
Right of Way	\$1,128,490.39	\$542,755.00
Construction	\$10,793,587.37	\$0

PUBLIC STATUS - Leftover funds from Blythewood Area Improvements will be moved over to cover the shortage on this project once approved by County Council. The Town of Blythewood supports this action.

Activities since last period:	
Activities for next period:	Reach out to OET to finalize design
Issues and resolutions:	5 parcels recommended for condemnation – under Legal review.

BLYTHEWOOD ROAD AREA IMPROVEMENTS

Project 274 | District 02

SCOPE

The proposed scope recommends roadway improvements in the Blythewood Road area specific to a prioritized listing as provided by the Town of Blythewood.

- Priority #1- Widen and improve McNulty Street from Main Street to Blythewood Road; •
- Priority #2- Widen, extend and improve Creech Road from Blythewood Road to Main Street; ٠
- Priority #3- Widen and improve Blythewood Road from I-77 to Main Street; •
- Priority #4- Widen and improve Blythewood Road from Syrup Mill to Fulmer Road. .



SCHEDULE

District: 02

ACTIVITY NAME	2018	2019	2020
Design			

COST STATUS

PHASE	*2020 Q2 ESTIMATE	EXPENDED TO DATE
Personnel	\$44,263.59	\$404.80
Design	\$2,512,520.33	\$166,667.79
Right of Way	\$5,141,152.44	\$0
Construction	\$13,302,063.64	\$0

PUBLIC STATUS – Staff is in the process of working with the OET to pick back up with design for this project.

Activities since last period: The OET submitted a fee proposal and staff has asked them to make some changes. Activities for next period: Once the fee is agreed upon, a new service order will be executed. **Issues and resolutions:**

BROAD RIVER RD. WIDENING

Project 275 | District 01

SCOPE

The proposed scope recommends a 5-lane section (4 travel lanes and a center turn lane) between Royal Tower Drive and Dutch Fork Road. Bicycle and pedestrian accommodations shall include on-street bike lanes and sidewalks.

SCDOT PIN: P029344

Project Length: 2.50 Mi

District: 01

PM: Jeff McNesby

Design: CECS, Inc.



SCHEDULE

ACTIVITY NAME	2018	2019	2020
Design			

COST STATUS

PHASE	*2020 Q2 ESTIMATE	EXPENDED TO DATE
Personnel	\$319,311.30	\$207,898.50
Design	\$2,944,071.99	\$1,428,147.26
Right of Way	\$5,220,601.75	\$0
Construction	\$21,579,771.33	\$0

PUBLIC STATUS

Based on Council's approval, this project will be descoped to widen the road to 3 lanes (2 driving lanes and a median) and also provide turning lanes at the intersections that are missing them at this time.

Activities since last period: Council approved descopes Activities for next period: Reach out to OET to finalize design Issues and resolutions:

CLEMSON RD. WIDENING

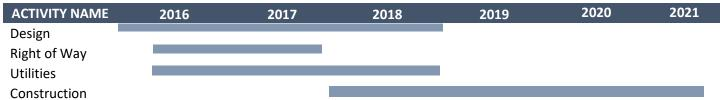
Project 276 | District 09,10

SCOPE

The proposed scope recommends a 5-lane section (4 travel lanes and a center turn lane) from Old Clemson Road to Sparkleberry Crossing with shared-use paths for bicyclists and pedestrians between Old Clemson Road and Chimneyridge Drive.



SCHEDULE



COST STATUS

PHASE	*2020 Q2 ESTIMATE	EXPENDED TO DATE
Personnel	\$587,138.26	\$218,970.24
Design	\$1,451,209.84	\$1,282,869.11
Right of Way	\$598,055.00	\$584 <i>,</i> 433.51
Construction	\$11,685,649.06	\$6,250,690.26

PUBLIC STATUS - Construction of the project is 65% complete. Construction activities throughout the project are underway including earthwork, storm drainage installation, utility relocations, installation of curb and gutter, shared use path, base installation and erosion control measures.

Activities since last period: Const. between Earth Rd and Cohn Rd, Waterline relocation, drainage from Earth to Perimeter Activities for next period: Complete cement stabilized base, complete waterline removal, cont. base between Chimney Ridge and Earth Rd.

HARDSCRABBLE RD. WIDENING

Project 277 | District 02, 07, 08, 09

SCOPE

The proposed scope includes widening Hard Scrabble Road to four travel lanes and adding a center merge/turn lane. The project will extend from Farrow Road to Kelly Mill Road. Sidewalks, bicycle lanes, and intersection improvements are included. The Richland Penny Program is funding \$29.86 million towards this \$90 million construction contract. SCDOT/COATS is funding the remaining costs. This project is being managed by the South Carolina Department of Transportation (SCDOT) and the Richland Penny Program is providing limited CEI services.

Project Length: 7.20 MiDistrict: 02, 07, 08, 09PM: SCDOTConstruction: Palmetto Corp.



SCHEDULE



COST STATUS

PHASE	*2020 Q2 ESTIMATE	EXPENDED TO DATE
Construction	\$29,860,000.00	\$28,240,529.00

PUBLIC STATUS

The South Carolina Department of Transportation (SCDOT) is managing this project and it is currently 40% complete. This project is scheduled for completion in Summer\Fall 2021.

LEESBURG RD. WIDENING

Project Length: 3.70 Mi

District: 10, 11

PM: SCDOT

Project 278 | District 10,11

SCOPE

This project is being managed by the South Carolina Department of Transportation (SCDOT). The proposed improvements consist of widening Leesburg Road from a two-lane section to a five- lane section from Fairmont Road to Lower Richland Boulevard and to include sidewalks along a portion of the project. The proposed project includes two travel lanes in each direction, a two-way left turn lane, a bridge replacement over Mill Creek, intersection realignments, sidewalks, widened outside lanes, and curb and gutters. The Richland Transportation Program is funding \$4 million towards this estimated \$49 million construction contract (per the current SCDOT STIP). SCDOT/COATS will fund all remaining costs.



SCHEDULE

ACTIVITY NAME	2020	2021	2022
Construction			

COST STATUS

PHASE	*2020 Q2 ESTIMATE	EXPENDED TO DATE
Construction	\$4,000,000.00	\$0

PUBLIC STATUS

Construction is anticipated to begin in summer 2020.

Leesburg Road IGA between Richland County and SCDOT was signed on May 20, 2020.

LOWER RICHLAND BLVD. WIDENING

Project 279 | District 11

SCOPE

The proposed scope recommends a 5-lane section (4 travel lanes and a center turn lane) between Rabbit Run and Garners Ferry Road and will include bicycle and pedestrian accommodations.

SCDOT PIN: P038202

Project Length: 0.60 Mi

District: 11

PM: Ali Eliadorani

Design: Mead & Hunt



SCHEDULE

ΑCTIVITY NAME	2020	2021	2022
Design			

COST STATUS

PHASE	*2020 Q2 ESTIMATE	EXPENDED TO DATE
Personnel	\$47,713.61	\$14,066.82
Design	\$1,122,239.83	\$329,022.89
Right of Way	\$291,860.00	\$0
Construction	\$3,538,186.56	\$0

PUBLIC STATUS

Based on Council's approval, this project will be descoped to perform intersection improvements by installing dedicated left-turn lanes at Garners Ferry and to install 5' sidewalks on both sides of the road from Rabbit Run to Garners Ferry.

Activities since last period: Council approved descopes Activities for next period: Reach out to OET to finalize design Issues and resolutions:

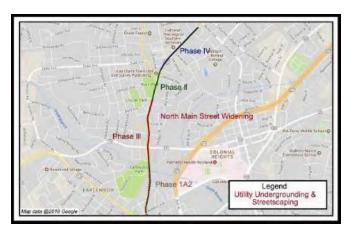
N. MAIN ST. WIDENING

Project 280 | District 04

SCOPE

The proposed scope recommends improving the existing deteriorating roadway surface by repaving, improving roadway aesthetics by using imprinted and textured pavement stamping for designated crosswalks and landscape improvements where appropriate, improving night safety with street lighting, and improving pedestrian routes and crosswalks. Other proposed improvements include relocating overhead utilities to underground. In addition to \$35.4M in funding from the Richland Transportation Penny program (\$5.4M from Intersections), this project is also being funded with a \$16.7M Tiger Grant, a \$1.3M Federal Earmark and \$5.8M from the City of Columbia for water and sewer work.

Project Length: 1.70 Mi
District: 04
PM: Kim Toney
Design: City of Columbia
Construction: L-J Construction, Inc.



SCHEDULE

ACTIVITY NAME	2019	2020	2021
Construction			

COST STATUS

PHASE	*2020 Q2 ESTIMATE	EXPENDED TO DATE
Personnel	\$5,166,392.96	\$4,163,784.29
Design	\$944,344.00	\$864,978.66
Right of Way	\$2,120,914.09	\$1,854,978.66
Construction	\$47,556,249.52	\$38,220,619.84

* Note: Additional funding for this project includes a \$16.7M Tiger Grant, a \$1.3M Earmark, \$5.8M from City of Columbia for water and sewer work, and \$5.4M from Richland Penny Intersections.

PUBLIC STATUS - Construction is approx. 74% complete; utility relocation is approx. 95% complete; storm drainage installation is approx. 75% complete; concrete curb & gutter, sidewalks, and driveways are approx. 50% complete; street lighting installation is approx. 40% complete

Activities since last period: Contractor initiated retaining wall construction at Monticello Avenue intersection and in front of Pearson's Funeral Home; street lighting installation; curb, gutter, driveway between Sunset and Monticello Activities for next period: Drainage construction for phase 4, roadway construction for phases 2-3, street lighting, finalize retaining wall

PINEVIEW RD. WIDENING

Project 281 | District 10, 11

SCOPE

The proposed scope recommends a 3-lane (2 travel lanes with center turn lane) widened roadway from Bluff Road to Shop Road and a 5-lane (4 travel lanes with a center turn lane) roadway from Shop Road to Garners Ferry Road. These improvements will accommodate bicyclists through the use of 4 foot on-street bike lanes and provide for pedestrians through the use of 5 foot sidewalks constructed behind the curb.

SCDOT PIN: P029306 Project Length: 2.90 Mi District: 10, 11 PM: Rasheed Muwwakkil Design: TBD



SCHEDULE

ACTIVITY NAME	2020	2021	2022
Design			

COST STATUS

PHASE	*2020 Q2 ESTIMATE	EXPENDED TO DATE
Personnel	\$221,741.76	\$311,690.90
Design	\$2,187,333.23	\$1,596,932.65
Right of Way	\$954,220.50	\$0
Construction	\$4,636,704.51	\$0

PUBLIC STATUS

Based on Council's approval, the scope will be revised to only widen Pineview between Shop and Garners Ferry to a 3 lane and to include bike\pedestrian improvements.

Activities since last period: Council approved descopes Activities for next period: Assign the project to an OET Issues and resolutions:

POLO RD. WIDENING

Project 282 | District 08, 09, 10

SCOPE

The proposed scope recommends a three-lane (two lanes with center turn lane) widened roadway from Two Notch Road to Mallet Hill Road with bicycle and pedestrian accommodations.

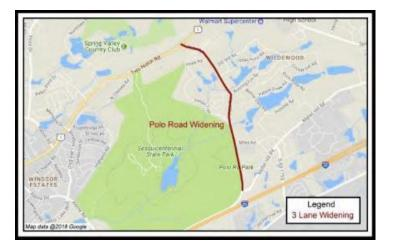
SCDOT PIN: P038201

Project Length: 1.90 Mi

District: 08, 09, 10

PM: Allison Steele

Design: Cox & Dinkins, Inc.



SCHEDULE

ACTIVITY NAME	2020	2021	2022
Design			

COST STATUS

PHASE	*2020 Q2 ESTIMATE	EXPENDED TO DATE
Personnel	\$29,030.59	\$23,124.48
Design	\$1,163,223.33	\$308,546.00
Right of Way	\$1,740,987.06	\$0
Construction	\$7,666,759.02	\$0

PUBLIC STATUS

Based on Council's approval, the scope will be revised to only provide intersection improvements (turning lanes) at the locations of the four intersections (Polo Rd. with Two Notch Rd., Running Fox Rd., Miles Rd., and Mallet Hill Rd), and then include bikeways and 5' sidewalks

Activities since last period: Council approved descopes

Activities for next period: Reach out to the OET to pick back up the design with the descope.

SHOP RD. WIDENING

Project 283 | District 10

SCOPE

The proposed scope recommends a 5-lane (4 travel lanes with a center turn lane) widened roadway with offset, shared use paths along both sides of the road (for bicycle and pedestrian accommodations) on Shop Road from George Rogers Boulevard to Mauney Drive.



SCHEDULE



COST STATUS

PHASE	*2020 Q2 ESTIMATE	EXPENDED TO DATE
Personnel	\$336,048.45	\$589,300.20
Design	\$2,670,089.57	\$1,899,542.35
Right of Way	\$6,689,668.88	\$104,265.00
Construction	\$22,050,941.35	\$0

PUBLIC STATUS

Based on Council's approval, the scope will be revised to widen the road to a 3-lane (2 travel lanes and one median) and include the bike lanes and sidewalks.

Activities since last period: Council approved descopes

Activities for next period: Reach out to the OET to pick back up the design with the descope.

SPEARS CREEK CHURCH RD. WIDENING

Project 284 | District 09 10

SCOPE

The proposed descope is to widen the road to a 3-lane in order to provide a median from Two Notch Rd. to Jacobs Mill Pond Rd.

SCDOT PIN: P038203

Project Length: 2.20 Mi

District: 09 10

PM: Mohammed Al-Tofan

Design: Holt Consulting, Inc.



SCHEDULE

ΑCTIVITY NAME	2020	2021	2022
Design			

COST STATUS

PHASE	*2020 Q2 ESTIMATE	EXPENDED TO DATE
Personnel	\$71,541.37	\$199.83
Design	\$1,673,126.10	\$0
Right of Way	\$3,375,000	\$0
Construction	\$14,880,332.53	\$0

PUBLIC STATUS

Activities since last period:

Activities for next period: Reach out to the OET to pick back up the design with the descope.

BULL ST. AND ELMWOOD AVE. INTERSECTION

Project 293 | District 04

SCOPE

The proposed scope recommends that Elmwood Avenue have an additional lane constructed on the south side of Elmwood Avenue beginning at Marion Street and ending at the Bull Street intersection to provide eight lanes and a raised concrete median. The existing southbound right- turn lane from Bull Street to Elmwood Avenue is proposed to be converted to a channelized free flow movement. Bull Street is proposed to be restriped to add an additional northbound through lane and remove the southbound dedicated right turn onto Calhoun Street. The leg of Elmwood Avenue that is used as the entrance to the old Department of Mental Health Facility will retain the existing lane configurations.



ACTIVITY NAME	2018	2019	2020	2021	2022	2023
Design						
Right of Way						
Utilities						
Construction						

COST STATUS

PHASE	*2020 Q2 ESTIMATE	EXPENDED TO DATE
Personnel	\$76,060.75	\$40,683.87
Design	\$395,486.81	\$331,125.89
Right of Way	\$185,885.00	\$42,575.00
Construction	\$3,141,378.46	\$0

PUBLIC STATUS

The design for this project is complete.

Activities since last period: Council approved descopes. This project was not descoped.

Activities for next period: Receive SCDOT ATP and County Land Disturbance Permit

Issues and resolutions: ROW is still needed from the church at the intersection.

CLEMSON RD. ABD SPARKLEBERRY LN. INTERSECTION

Project 295 | District 09, 10

SCOPE

The proposed scope recommends improvements to the Clemson Road and Sparkleberry Lane intersection to increase intersection capacity. The project limits along Clemson Road begin at the Corporate Park Drive/Frontage Road Intersection and end at Sparkleberry Crossing Road intersection and the limits along Sparkleberry Lane begin at Clemson Road and end at Mallet Hill Drive.

SCDOT PIN: P029311

District: 09, 10

PM: Allison Steele

Design: Cox & Dinkins, Inc.



SCHEDULE

ACTIVITY NAME	2018	2019	2020	2021	2022	2023
Design						
Right of Way						
Utilities	I					
Construction						

COST STATUS

PHASE	*2020 Q2 ESTIMATE	EXPENDED TO DATE
Personnel	\$497,493.97	\$544,653.84
Design	\$1,414,864.15	\$627 <i>,</i> 631.84
Right of Way	\$3,917,888.00	\$3,229,910.40
Construction	\$6,669,753.88	\$0

PUBLIC STATUS

A value engineering study was performed and has received approval from SCDOT.

Activities since last period: Council approved descopes. This project was not descoped except for the removal of SUPs.

Activities for next period: Reach out to OET to begin design of this project.

GARNERS FERRY RD. AND HARMON RD. INTERSECTION

Project 297 | District 11

SCOPE

The proposed scope recommends that Garners Ferry Road be widened to provide a dedicated right turn lane onto Harmon Road. It is also proposed to provide widening along Harmon Road to provide turn lanes. No modifications to Horrell Hill Road are proposed with this project. A new traffic signal is to be installed with the proposed project.



PUBLIC STATUS

Council has approved descope recommendations. This project was descoped to only perform a detailed traffic study at this time. Based on Council's approval, a traffic study will be performed in order to determine a suitable recommendation for this intersection.

Activities since last period: Activities for next period: Reach out to OET to perform traffic study.

NORTH SPRINGS RD. AND HARRINGTON RD. INTERSECTION

Project 301 | District 08, 09

SCOPE

The proposed scope recommends that North Springs Road be widened to provide a left turn lane for both the northbound and southbound directions while providing additional widening along Harrington Road to increase turning storage.

SCDOT PIN: P030841

District: 08, 09

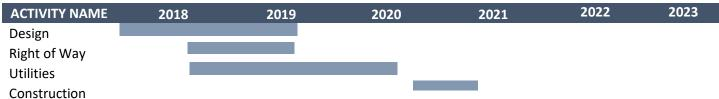
PM: Jeff McNesby

Design: Cox & Dinkins, Inc.

Construction: Palmetto Corp. of Conway



SCHEDULE



COST STATUS

PHASE	*2020 Q2 ESTIMATE	EXPENDED TO DATE
Personnel	\$48,920.97	\$37,114.74
Design	\$171,138.08	\$161,322.68
Right of Way	\$48,348.00	\$48,348.00
Construction	\$1,065,721.67	\$332,797.05

PUBLIC STATUS - NTP issued on 2\3\2020 and construction began February 2020. Anticipated completion is October 2020.

Activities since last period: Drainage complete, sidewalk 85% complete, curb\gutter 85% complete, asphalt 70% complete

Activities for next period: Complete all construction

Issues and resolutions: Convey permanent ROW to SCDOT

SCREAMING EAGLE RD. AND PERCIVAL RD. INTERSECTION

Project 303 | District 09, 10

SCOPE

The proposed scope recommends realigning Screaming Eagle Road to bring the angle of the intersection closer to 90 degrees which will improve safety as well as widening Screaming Eagle Road to provide left and right turn lanes to improve capacity. Percival Road will also be widened to provide a left turn lane onto Screaming Eagle Road.

SCDOT PIN: P030840

District: 09, 10

PM: Mohammed Al-Tofan

Design: Cox & Dinkins, Inc.



SCHEDULE

ACTIVITY NAME	2018	2019	2020	2021	2022	2023
Design						

COST STATUS

PHASE	*2020 Q2 ESTIMATE	EXPENDED TO DATE
Personnel	\$64,284.54	\$58,383.94
Design	\$307,217.50	\$225,881.71
Right of Way	\$22,525.00	\$22,525.00
Construction	\$1,205,972.96	\$0

PUBLIC STATUS

Based on Council approval, this project will be descoped to leaving it in its current location and improve the current intersection by adding a turning lane to address the LOS at the 4th leg, which is the only one with capacity issues. Install the traffic signal as planned.

Activities since last period:

Activities for next period: Reach out to OET to revise design.

SHOP RD. EXTENSION PHASE 2

Project 324 | District 10, 11

SCOPE

The proposed descope includes proceeding with Alternate 4 from Shop Rd. Ext. Ph. 1 to Montgomery Ln. and then allow traffic to continue on Montgomery. Also, perform any needed intersection improvements along Montgomery\Old Hopkins, and add improve safety at existing railroad crossing.

SCDOT PIN: P038204District: 10, 11PM: Kim ToneyDesign: TBD

SCHEDULE

ACTIVITY NAME	2018	2019	2020	2021	2022	2023
Design						

COST STATUS

PHASE	*2020 Q2 ESTIMATE	EXPENDED TO DATE
Personnel	\$87,194.10	\$70,002.85
Design	\$2,916,524.00	\$827,283.65
Right of Way	\$4,155,000.00	\$0
Construction	\$19,841,281.90	\$0

PUBLIC STATUS

Activities since last period: A U.S. Department of Transportation BUILD Grant application was submitted on May 18, 2020.

Activities for next period: Assign to OET to begin design.

INNOVISTA – GREENE ST. PHASE 2

Project 321 | District 05

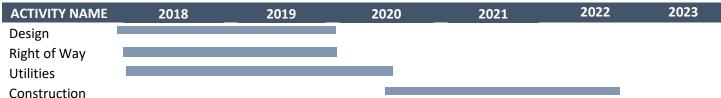
SCOPE

This project consists of converting Greene Street from a 4-lane and 2-lane roadway to a 3-lane curb and gutter roadway with sidewalks and dedicated bike lanes from Huger Street to Gadsden Street. Additionally, this project includes a new bridge over the Norfolk Southern and CSX railroads to reconnect Greene Street. The project also includes permanently closing Devine Street between Pulaski Street and Gadsden Street and Gadsden Street behind the USC Greek Village at the Norfolk Southern crossings once the Greene Street roadway and bridge are open to traffic.

SCDOT PIN: P038231
District: 05
PM: Ali Eliadorani
Design: HDR
Construction: Crowder



SCHEDULE



COST STATUS

PHASE	*2020 Q2 ESTIMATE	EXPENDED TO DATE
Personnel	\$713,068.36	\$615,813.63
Design	\$1,322,404.00	\$1,340,284.52
Right of Way	\$2,098,821.00	\$1,846,514.55
Util.\Const.	\$19,083,855.42	\$3,369,486.73

PUBLIC STATUS - Construction is approximately 9% complete. Utilities continue relocating. Storm drainage installation is in progress. There are three (3) change orders so far that makes the original contract amount of \$16,060,530.35 to a total contract amount of \$16,116,505.38.

Activities since last period: Construction continues. Change Order 4 related to the delay caused by CSX has been approved.

Activities for next period: Continue all work

Issues and resolutions: CSX flagger delay, all installed bents had to be removed and repoured due to failure issues, NPDES permit had to be modification due to extra excavation. Delay in overhead Dominion lines over railroad, expected to be completed mid-June. The footers for End Bent 2 had to be redone.

BROAD RIVER CORRIDOR NIP

Project 330 | District 02, 04, 05

SCOPE

The scope of the proposed neighborhood improvement project(s) will be determined in Phase 1 (concept phase) of this project. Project(s) and scope options will be selected directly from the approved Richland County Neighborhood Master Plan and refined based upon public and stakeholder input and available funding.

District: 02, 04, 05

PM: Allison Steele

Design: Parrish & Partners, LLC



SCHEDULE

ACTIVITY NAME	2018	2019	2020	2021	2022	2023
Design						

COST STATUS

PHASE	*2020 Q2 ESTIMATE	EXPENDED TO DATE
Personnel	\$17,659.29	\$1,170.89
Design	\$2,000,000.00	\$99 <i>,</i> 204.58
Right of Way	\$5,600,000.00	\$0
Construction	\$14,200,397.71	\$0

PUBLIC STATUS

The Concept Report was completed on April 8, 2019 and approved by County Council on May 7, 2019. The plan proposes intersection improvements at Bush River Rd., St. Andrews Rd., and Greystone Blvd.

Activities since last period: Council approved descopes. This project was not descoped except for the removal of landscaped medians, mast arms, and lighting.

Activities for next period: Reach out to OET to begin design.

BROAD RIVER RD. NIP

Project 325 | District 04

SCOPE

The Broad River Neighborhood Master Plan includes four projects that are included in the Transportation Penny Program. The four projects, selected through a process of public input, include sidewalks and some streetscape enhancements. The projects included are: McRae Street Sidewalk, Gibson Street Sidewalk, Pearl Street Sidewalk and Hart Street Sidewalk. The design of this project was delivered in two phases: Phase 1 consisted of developing a conceptual report outlining proposed scope of work based on stakeholder and public input. Phase 2 consisted of implementation and development of final design according to the recommendations from Phase 1.



SCHEDULE

ACTIVITY NAME	2015	2016	2017	2018	2019	2020
Design						
Construction						

COST STATUS

PHASE	*2020 Q2 ESTIMATE	EXPENDED TO DATE
Personnel	\$78,619.03	\$85,897.04
Design	\$278,709.85	\$230,472.27
Right of Way	\$3,360.00	\$3,360.00
Construction	\$941,298.50	\$693,847.14

PUBLIC STATUS - The project has been substantially completed, the final walk through has been completed. The contractor has resolved all of the discrepancies. The contractor owes the County the close-out documents. After the County receives the close-out, the close-out packages will be submitted to SCDOT for the final approval of the Project.

Activities since last period: The contractor has resolved all discrepancies. Activities for next period: Contractor is working on getting together the closeout documents. Issues and resolutions:

CANDLEWOOD NIP

Project 327 | District 08

SCOPE

The scope of the proposed neighborhood improvement project was determined in Phase 1 (concept phase) of this project. The project scope was selected directly from the approved Richland County Neighborhood Master Plan and refined based on public and stakeholder input and available funding. Phase 2 includes design and construction of the following: 1) Harrington Drive Sidewalk, 2) Athena Drive Sidewalk, and 3) Green Springs Drive Sidewalk. Phase 3 includes design and construction of the following: 1) Arcola Drive Sidewalk, 2) Concourse Drive Sidewalk, and 3) N. Chateau Drive Sidewalk.

Project Length: 2.23 MiDistrict: 08PM: Kim ToneyDesign: CECS, Inc.Construction: AOS Specialty (Ph. 2)\Corley (Ph. 3)



SCHEDULE

ACTIVITY NAME	2015	2016	2017	2018	2019	2020
Design						
Utilities						
Construction						

COST STATUS

PHASE	*2020 Q2 ESTIMATE	EXPENDED TO DATE
Personnel	\$86,856.34	\$64,601.54
Design	\$175,860.83	\$144,857.37
Right of Way	\$10,000.00	\$0
Construction	\$1,577,282.84	\$805,130.63

PUBLIC STATUS

Construction of 5' wide sidewalk is complete.

Activities since last period: Final Walkthrough

Activities for next period: Project Closeout

CRANE CREEK NIP

Project 328 | District 04, 07

SCOPE

The scope of this project was determined in Phase 1 (concept phase) and was selected directly from the approved Richland County Neighborhood Master Plan and refined based public and stakeholder input and available funding. The project will be further broken down into two phases. Phase 2 will include (1) new sidewalk and streetscape improvements along Blue Ridge Terrace, Heyward Brockington Road, and Crane Church Road; and (2) streetscape improvements along Monticello Road. Phase 3 will include new sidewalks along Dakota Drive, Seagull Lane, Roberson Street, and Lincolnshire North Drive.

Project Length: 11.13 Mi

District: 04, 07

PM: Rasheed Muwwakkil, Sr.

Design: Cox & Dinkins, Inc.



SCHEDULE



COST STATUS

PHASE	*2020 Q2 ESTIMATE	EXPENDED TO DATE
Personnel	\$84,886.07	\$39,540.60
Design	\$2,076,000.00	\$558,272.84
Right of Way	\$71,500.00	\$0
Construction	\$4,735,315.94	\$0

PUBLIC STATUS - Design services for Blue Ridge Terrace, Heyward Brockington Road, and Crane Church Road are ongoing and are approximately 70% complete.

Activities since last period: The OET, Cox and Dinkins completed the scope of services for Crane Creek NIP Phase III and submitted the fee break for Review by the County.

Activities for next period: The County is in the process of reviewing the fee estimate and will conduct a fee negotiation with the OET to ensure the pricing is fair and equitable. The OET is also in the process of completing the plans for Phase II and will submit them to the County for review and approval as well.

DECKER\WOODFIELD NIP

Project 326 | District 03, 08, 10

SCOPE

The scope of the proposed neighborhood improvement project was determined in Phase 1 (concept phase) of this project. The project scope was selected directly from the approved Richland County Neighborhood Master Plan and refined based on public and stakeholder input and available funding. The project will be further broken down into two phases. Phase 2 will include design and plan development for Brookfield Sidewalk, Faraway Sidewalk and the Chatsworth Pedestrian Connector. Phase 3 will include Decker Blvd Streetscape improvements including intersection improvements along Decker Blvd.

Project Length: 4.00 Mi


District: 03, 08, 10

PM: Mohammed Al-Tofan

Design: Holt Consulting Co.



SCHEDULE



COST STATUS

PHASE	*2020 Q2 ESTIMATE	EXPENDED TO DATE
Personnel	\$178,103.35	\$96,334.35
Design	\$1,027,869.40	\$708,269.42
Right of Way	\$970,020.00	\$8,520.00
Construction	\$5,824,007.25	\$0

PUBLIC STATUS

Two public meetings have been conducted to-date to determine project scope as part of Ph. 1. Phase 2 design is approximately 99% complete and includes final construction plans of Brookfield Sidewalk, Faraway Sidewalk and Chatsworth Connector. Right-of-Way acquisition for Faraway Drive Sidewalk is complete. Phase 3 design is approximately 50% complete and includes Decker Blvd Intersection Improvements.

Activities since last period: Work has begun to finalize the bid package for Faraway Dr.

Activities for next period: Finalize the bid package.

SERN NIP

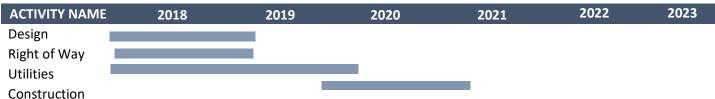
Project 318 | District 11

SCOPE

The Southeast Richland Neighborhood Master Plan includes three projects that are included in the Transportation Penny Program. The three projects are: (1) Multi-use path on Rabbit Run from Garners Park Road to Lower Richland Blvd; (2) Multi-use path on Lower Richland Blvd from Rabbit Run to the High School; (3) Garners Park Road: 2-lane road on new location from US 76/378 (Garners Ferry Road)/Garners Ferry Sports Complex to S-2089 (Rabbit Run), approximately 0.5 miles. A fourth project was included to correct an existing drainage problem with Rabbit Run.



SCHEDULE



COST STATUS

PHASE	*2020 Q2 ESTIMATE	EXPENDED TO DATE
Personnel	\$227,089.54	\$272,171.96
Design	\$591,370.04	\$521,579.47
Right of Way	\$263,856.43	\$263,856.43
Construction	\$5,613,684.00	\$2,134,645.11

PUBLIC STATUS - Construction of the project is approximately 40% complete.

Activities since last period:

Activities for next period: Rabbit Run Connector\Garners Ferry construction, Lower Richland SUP construction, Garners Ferry drainage work and lane shift

Issues and resolutions: There is a conflict with the new drainage on Garners Ferry Rd. Our CE&I\OET firm Parrish & Partners has provided a solution for the contractor

TRENHOLM ACRES\NEWCASTLE NIP

Project 329 | District 03

SCOPE

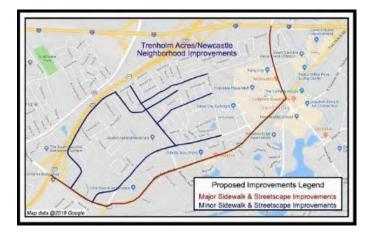
The scope of the proposed neighborhood improvement project(s) will be determined in Phase 1 (concept phase) of this project. Project(s) and scope options will be selected directly from the approved Richland County Neighborhood Master Plan and refined based upon public and stakeholder input and available funding.

Project Length: 8.83 Mi

District: 03

PM: Mohammed Al-Tofan

Design: Mead & Hunt



Name District(s) Status 1 Claudia Drive Sidewalk (Humphrey Dr to Roof St) 03 **Design Phase** 2 Humphrey Drive Sidewalk (Shakespeare Rd to Parkingson Dr) 03 **Design Phase** 3 Nancy Avenue Sidewalk (Humphrey Dr to Roof St) **Design Phase** 03 4 Shakespeare Road Sidewalk (Fontaine Rd to Roof St) 03 **Design Phase** 5 Sprott Street Sidewalk (Humphrey Dr to Hearn Dr) 03 Design Phase 6 Warner Drive Sidewalk (Fontaine Rd to Westmore Dr) 03 **Design Phase** 7 Westmore Drive Sidewalk (Frontage Rd to Humphrey Dr) 03 Design Phase

SCHEDULE

ACTIVITY NAME	2018	2019	2020	2021	2021 2022
Design					
COST STATUS					
PHASE	*2020 Q2 ESTIMATE	EXPENDED 1	O DATE		
Personnel	\$9,893.09		\$2,343.36		
Design	\$697,000.00	\$10	09,525.04		
Right of Way	\$14,000.00		\$0		
Construction	\$4,179,106.91		\$0		

PUBLIC STATUS

Activities since last period: Council approved descopes. This project was descoped to remove landscaped medians.

Activities for next period: Assign OET to begin design

COLUMBIA MALL GREENWAY

Project 131 | District 03, 08

SCOPE

The proposed project is a greenway which bypasses the congested areas around Columbia Mall, beginning at Trenholm Road North of O'Neil Ct. to Trenholm Road South of Dent Middle School.

Project Length: 1.2 Mi

District: 03, 08

PM: Allison Steele

Design: TBD



SCHEDULE

ACTIVITY NAME	2018	2019	2020	2021	2021 2022
Design					
COST STATUS					
PHASE	*2020 Q2 ESTIMATE	EXPENDED T	O DATE		
Personnel	\$2,864.24		\$0		
Design	\$100,000.00		\$0		
Right of Way	\$25,000.00		\$0		
Construction	\$520,591.76		\$0		

PUBLIC STATUS

County Council held a Greenway Work Session on July 23, 2019 regarding reallocation of funds within the Greenway Program. At the October 1, 2019 County Council meeting, Council decided that approval of the Greenway Recommendations requires three readings and a public hearing. All readings have been approved.

Activities since last period: Greenway Information Meeting was held on March 11, 2020

Activities for next period: Assign OET to begin design

CRANE CREEK GREENWAY

Project 133 | District 04

SCOPE

The scope of the proposed Greenway(s) will be determined in Phase 1 (concept phase) of this project and refined based on public and stakeholder input and available funding. Proposed project sections include: 1) Section A: Canal Riverwalk to Monticello Rd; 2) Section B: Canal Riverwalk to Mountain Drive; 3) Section C: Canal Riverwalk to CIU campus.

Project Length: 0.76 Mi.

District: 04

PM: Mohammed Al-Tofan

Design: Cox & Dinkins, Inc.



SCHEDULE

ACTIVITY NAME	2018	2019	2020	2021	2022	2023
Design						

COST STATUS

PHASE	*2020 Q2 ESTIMATE	EXPENDED TO DATE
Personnel	\$24,629.72	\$0
Design	\$313,820.51	\$124,583.12
Right of Way	\$176,000.00	\$0
Construction	\$1,760,997.02	\$0

PUBLIC STATUS

The Concept Report was completed on February 15, 2019 and approved by County Council on April 2, 2019. County Council held a Greenway Work Session on July 23, 2019 regarding reallocation of funds within the Greenway Program. Council has approved changes at all three readings. Only Section B will be constructed and funding from Sections A and C will be transferred to this phase.

Activities since last period: Phase 2 design scope preparation.

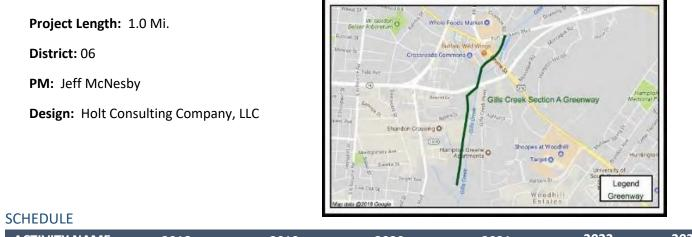
Activities for next period: Finalize scope and negotiate a fee with the OET. A site visit will be held with the City of Columbia on July 31st.


GILLS CREEK GREENWAY

Project 136 | District 06

SCOPE

The scope of this project was identified in Phase 1 (concept phase) of this project, and was based on public and stakeholder input, impact studies, and costs. Phase 2 scope includes approximately two thousand five hundred (2,500) linear feet of a greenway and trail with boardwalks and supporting facilities that extend along Gills Creek from S-2205 (Beecliff Drive) to S-407 (Mikell Lane). Phase 3 scope includes approximately two thousand four hundred fifty (2,450) linear feet of a greenway and trail with boardwalks and supporting facilities that extend along Gills Creek from SC 760 (Fort Jackson Boulevard) to S-2205 (Beecliff Drive).





COST STATUS

PHASE	*2020 Q2 ESTIMATE	EXPENDED TO DATE
Personnel	\$77,373.51	\$34,247.87
Design	\$906,661.53	\$416,286.24
Right of Way	\$0	\$0
Construction	\$4,392,688.96	\$0

PUBLIC STATUS

Council held a Greenway Work Session on July 23, 2019 regarding reallocation of funds within the Greenway Program. Council has approved changes at all three readings. Only Section A will be constructed and funding from Sections B and C will be transferred to this phase.

Activities since last period: Design scope updates for PH. 2-4 under review by staff Activities for next period: Finalize scope and direct OET to restart design work Issues and resolutions: Plans need revision to extend greenway to Timberlane Dr.

POLO RD\WINDSOR LAKE GREENWAY

Project 140 | District 08

SCOPE

The scope of the proposed Greenway(s) will be a new 4,000 LF greenway from Windsor Lake Boulevard to the intersection of Alpine Road and Polo Road.



Design

COST STATUS

PHASE	*2020 Q2 ESTIMATE	EXPENDED TO DATE
Personnel	\$4,596.64	\$0
Design	\$196,308.96	\$0
Right of Way	\$35,000.00	\$0
Construction	\$371,052.40	\$0

PUBLIC STATUS

Council held a Greenway Work Session on July 23, 2019 regarding reallocation of funds within the Greenway Program. Council has approved changes at all three readings. This project did not have changes to the scope; however, Council did approve to not proceed with the Dutchman Blvd. and the Old Leesburg Greenways so their funding will be added to this project.

Activities since last period: Greenway Information Meeting was held on March 11, 2020

Activities for next period: Assign the project to an OET

SMITH\ROCKY BRANCH GREENWAY

Project 143 | District 04

SCOPE

The scope of the proposed Greenway(s) will be determined in Phase 1 (concept phase) of this project and refined based on public and stakeholder input and available funding. Proposed project sections include: 1) Section A: Northern Three Rivers to Clement Road; 2) Section B: Clement Road to Colonial Drive;

3) Section C: Granby Park to Gervais Street.

 Project Length: 1.70 Mi.

 District: 04

 PM: Rasheed Muwwakkil, Sr.

 Design: Holt Consulting, Inc.

SCHEDULE

ACTIVITY NAME	2018	2019	2020	2021	2022	2023
Design						

COST STATUS

PHASE	*2020 Q2 ESTIMATE	EXPENDED TO DATE
Personnel	\$33,031.85	\$0
Design	\$578,592.00	\$139,691.80
Right of Way	\$320,000.00	\$0
Construction	\$1,815,997.15	\$0

PUBLIC STATUS

Council held a Greenway Work Session on July 23, 2019 regarding reallocation of funds within the Greenway Program. Council has approved changes at all three readings. Only Section C will be constructed and funding from Sections A and B will be transferred to this phase.

Activities since last period: Greenway Information Meeting was held on March 11, 2020

Activities for next period: Have OET restart design on this project

THREE RIVERS GREENWAY

Project 144 | District 05

SCOPE

The proposed Three Rivers Greenway Extension Ph. 1 project incorporates an 8-foot-wide concrete trail that undulates from I-26 along the Saluda River, and continues past Riverbanks Zoo to the confluence of the Saluda and Broad Rivers. Features of the greenway will include boardwalks, a maintenance building, security lighting, renovated boat ramp, parking lot, environmentally friendly public restrooms, signage and information kiosks.



SCHEDULE



COST STATUS

PHASE	*2020 Q2 ESTIMATE	EXPENDED TO DATE
Personnel	\$746,120.11	\$573,511.22
Design	\$99,194.00	\$89,699.66
Right of Way	\$192,040.00	\$50,340.00
Construction	\$6,864,887.89	\$6,521,473.38

PUBLIC STATUS

Construction of the project is approximately 95% complete. Finalization of design and construction of approximately 500 feet of the concrete trail adjacent to the railroad continues due to requirements of the railroad.

Activities since last period: Staff met onsite with Arcadis to review CSX's requirements for encroachment

Activities for next period: As-builts\surveys, Connection to Boyd Island, Obtain CSX approval to construct in their ROW

Issues and resolutions: Project needs to be turned over to City

ALPINE RD. SIDEWALK (TWO NOTCH RD TO PERCIVAL RD)

Project 146 | District 03, 08, 10

SCOPE

Scope includes resurfacing of Alpine Rd from Two Notch Rd to Percival Rd and a sidewalk will be constructed on one side. Project includes SCDOT resurfacing funds.

Project Length: 2.4 Mi.


District: 03, 08, 10

PM: Rasheed Muwwakkil, Sr.

Design: Mead & Hunt



SCHEDULE



COST STATUS

PHASE	*2020 Q2 ESTIMATE	EXPENDED TO DATE
Personnel	\$39,547.64	\$50,497.55
Design	\$620,000.00	\$307,716.52
Right of Way	\$29,176.80	\$20,730.00
Construction	\$4,604,864.33	\$178,326.86

* Note: Funding includes \$803K in Federal Resurfacing funds and a \$180K Federal TAP Grant. Note: Referendum amount includes Sidewalk and Bikeway project funds.

PUBLIC STATUS - The design for the project is 99% complete and it is in the final approval phase. The right of ways acquisition and certification is 100% complete. After the SCDOT approves the design, the County will complete the bid documents, so the project can be advertised.

Activities since last period: Final plans have been submitted to SCDOT

Activities for next period: Obtain ATP and MS4 Permit

HARRISON RD. SIDEWALK Package S12(TWO NOTCH RD TO FOREST DR)

Project 164 | District 03

SCOPE

Project consists of a 5 ft. wide sidewalk on one side of Harrison Road from Two Notch Road to Forest Drive.

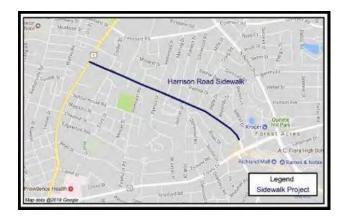
Project Length: 1.2 Mi.

District: 03

PM: Rasheed Muwwakkil, Sr.

Design: Mead & Hunt

Construction: AOS Specialty



SCHEDULE

ACTIVITY NAME	2016	2017	2018	2019	2020	2021
Design						
Right of Way						
Utilities						
Construction						

COST STATUS

PHASE	*2020 Q2 ESTIMATE	EXPENDED TO DATE
Personnel	\$36,957.74	\$56,749.38
Design	\$270,000.00	\$216,755.88
Right of Way	\$96,240.00	\$92,165.00
Construction	\$1,507,122.22	\$392,762.17

PUBLIC STATUS – Construction is approximately 30% complete.

Activities since last period: The contractor continues to install the 18" smooth wall pipe. They have installed an additional 419 LF of the 18" smooth wall pipe, catch basins, drop inlets and junction boxes. They have also began the construction of the retaining wall.

Activities for next period: Continue with drainage and retaining wall installation.

10100 2020

PERCIVAL RD. SIDEWALK (FOREST DR TO DECKER BLVD)

Project 178 | District 06, 08, 10

SCOPE

Project consists of a 5 ft. wide concrete sidewalk on one side along Percival Road from Forest Drive to Decker Boulevard.

Project Length: 1.5 Mi.

District: 06, 08, 10

PM: Mohammed Al-Tofan

Design: Holt Consulting



SCHEDULE

ACTIVITY NAME	2016	2017	2018	2019	2020	2021
Design						
Right of Way						
Utilities						
Construction						

COST STATUS

PHASE	*2020 Q2 ESTIMATE	EXPENDED TO DATE	
Personnel	\$40,960.87	\$152,274.07	* Note: Funding for this project includes \$2.5M in CTC funds.
Design	\$344,353.20	\$237,419.20	
Right of Way	\$7,140.00	\$1,350.00	
Construction	\$2,076,995.18	\$0	

PUBLIC STATUS

70% Complete Final Right-of-Way plans have been prepared. Subsurface utility engineering services are complete. Service Order modification request from On-Call Engineering Team (OET) was submitted to County on September 19, 2019. Modification was requested due to analysis of new proposed drainage analysis. Waiting on Staff Augmentation contracts to be executed so that a new ROW manager can work on any ROW needed for this project.

Activities since last period:

Activities for next period: Staff review and approve service order modification for the new proposed drainage system

POLO RD. SIDEWALK Package S13 (MALLET HILL RD TO ALPINE RD)

Project 180 | District 08, 09, 10

SCOPE

Project consists of a shared-use path along the north side of Polo Rd. from Alpine Rd. to Mallet Hill Rd.

Project Length: 1.7 Mi.

District: 08, 09, 10

PM: Mohammed Al-Tofan

Design: Mead & Hunt

Construction: Palmetto Sitework



SCHEDULE

ACTIVITY NAME	2016	2017	2018	2019	2020	2021
Design						
Right of Way		-				
Utilities						
Construction						

COST STATUS

PHASE	*2020 Q2 ESTIMATE	EXPENDED TO DATE
Personnel	\$64,821.09	\$54,919.71
Design	\$235,000.00	\$181,159.52
Right of Way	\$251,690.00	\$208 <i>,</i> 458.88
Construction	\$1,876,851.50	\$736,327.71

PUBLIC STATUS - Construction began on March 16, 2020. Completion date will be 400 days from the start date.

Activities since last period: Earthwork, drainage and concrete installation

Activities for next period: Continue with sidewalk installation

Issues and resolutions: There are many utility conflicts that require continuous coordination with all utilities including City of Columbia and SCDOT.

SIDEWALK PACKAGE S-6 SCHOOL HOUSE RD\MAGNOLIA ST

Project 589 | District 08, 09, 10

SCOPE

The scope of work for Sidewalk Package "S6" includes the construction of a sidewalk along one side of Magnolia Street (from Pinehurst Road to Two Notch Road) and School House Road (from Two Notch Rd to Ervin St).

Project Length: 0.69 Mi.

District: 03

PM: Allison Steele

Design: Mead & Hunt

Construction: Armstrong Contractors



SCHEDULE

ACTIVITY NAME	2016	2017	2018	2019	2020	2021
Design						
Right of Way						
Utilities						
Construction						-

COST STATUS

PHASE	*2020 Q2 ESTIMATE	EXPENDED TO DATE
Personnel	\$38,459.28	\$16,587.51
Design	\$131,427.01	\$130,214.44
Right of Way	\$8,300.00	\$4 <i>,</i> 950.00
Construction	\$681,647.13	\$678,802.21

PUBLIC STATUS

Construction is 99% complete.

Activities since last period: The OET provided a solution for the issue at 2725 Magnolia St.

Activities for next period: Armstrong will finish punch list items and implement the OET's drainage solution

SIDEWALK PACKAGE S-10 CLEMSON RD. PH. 1 SIDEWALK

Project 769 | District 09, 10

SCOPE

Project scope includes the design and construction of 5-foot concrete sidewalks along the following road: Clemson Road Phase 1 (Frontage Rd to Percival).

Project Length: 0.41 Mi.

District: 09, 10

PM: Rasheed Muwwakkil, Sr.

Design: PDT



SCHEDULE

ACTIVITY NAME	2018	2019	2020	2021	2022	2023
Construction						

COST STATUS

PHASE	*2020 Q2 ESTIMATE	EXPENDED TO DATE
Personnel	\$11,310.12	\$227.34
Design	\$36,593.20	\$0
Right of Way	\$2,859.18	\$0
Construction	\$341,293.24	\$18,310.37

PUBLIC STATUS

Design was completed by the PDT, and a draft bid package is available.

Activities since last period:

Activities for next period: Finalize bid package, check on SCDOT ATP and MS4 permit

SIDEWALK PROGRAM

Project 41

SCOPE

Scope includes the planning, design and construction of sidewalks in Richland County as identified in the 2012 Transportation Sales Tax Referendum.

1 Alpine Rd Sidewalk (Two Notch Rd to Percival Rd)	3, 8, 10	2021 Construction
2 Leesburg Rd. Sidewalk (Garners Ferry Rd to Semmes Rd)	11	2021 Construction
3 Percival Rd Sidewalk (Forest Dr to Decker Blvd)	6	2021 Construction
4 Polo Rd Sidewalk (Mallet Hill Rd to Alpine Rd)	8, 9, 10	Under Construction
5 Clemson Rd Sidewalk (Two Notch Rd to Percival Rd)	9, 10	Available to construct
6 Harrison Rd Sidewalk (Two Notch Rd to Forest Dr)	3	Under Construction
7 Clemson Rd Sidewalk (Longtown Rd to Two Notch Rd)	7, 8, 9	Project Complete
8 Atlas Rd Sidewalk (Fountain Lake Way to Garners Ferry Rd)	11	Construct with Widening
9 Prospect Rd Sidewalk (Wilmot Ave to Yale St)	5	Deferred by Council based on public input
10 Shandon St Sidewalk (Rosewood Dr to Heyward St)	5	Deferred by Council based on public input
11 Shandon St Sidewalk (Wilmot Ave to Wheat St)	5	Deferred by Council based on public input
12 Bluff Rd Sidewalk (Rosewood Dr to Beltline Blvd)	10	In Design. Construct with Widening.
13 Broad River Rd Sidewalk (Royal Tower Rd to Woodrow St)	1	In Design. Construct with Widening.
14 Lower Richland Sidewalk (Rabbit Run Rd to Garners Ferry Rd)	11	In Design. Construct with Widening.
15 Polo Rd Sidewalk (Two Notch Rd to Mallet Hill Rd)	8, 9, 10	In Design. Construct with Widening.
16 Sunset Dr Sidewalk (Elmhurst Rd to River Dr)	4	Design underway. 2020 Construction.
17 Magnolia St Sidewalk (Two Notch Rd to Pinehurst Rd)	3	Project Complete
18 School House Rd Sidewalk (Two Notch Rd to Ervin St)	3	Under Construction
19 Koon Rd Sidewalk (Malinda Rd to Farmview St)	3	Project Complete
20 Assembly St Sidewalk (Whaley St to Beltline Blvd)	5,10	Planning (pending approval)
21 Broad River Rd Sidewalk (Harbison Blvd to Bush River Rd)	2, 4, 5	Planning (pending approval)
22 Broad River/LMB Sidewalk (I-26 to Harbison Blvd)	2	Planning (pending approval)
23 Fort Jackson Blvd Sidewalk (Wildcat Rd to I-77)	6	Planning (pending approval)
24 Huger St Sidewalk (Blossom St to Gervais St)	5	Planning (pending approval)
25 Two Notch Rd Sidewalk (Alpine Rd to Spears Creek Church)	3, 7, 8, 9	Planning (pending approval)
26 Blossom St. Sidewalk (Williams St to Huger St)	5	Project Complete
27 Blythewood Rd Sidewalk (I-77 to Main St)	2	Project Complete
28 Bratton St Sidewalk (King St to Maple St)	5	Project Complete
29 Broad River Rd Sidewalk (Greystone Blvd to Broad River	4, 5	Project Complete
30 Calhoun St Sidewalk (Gadsden St to Wayne St)	4	Project Complete
31 Colonial Dr Sidewalk (Harden St to Academy St)	4	Project Complete
32 Columbiana Dr Sidewalk (Lex. Co. Line to Lake Murray Blvd)	2	Project Complete
33 Franklin St Sidewalk (Sumter St. to Bull St)	4	Project Complete
34 Gervais St. Sidewalk (Gist St. to 450' w Gist)	5	Project Complete
35 Gervais St. Sidewalk (Gist St. to Huger St.)	5	Project Complete
36 Grand St Sidewalk (Shealy St to Hydrick St)	4	Project Complete
37 Jefferson St Sidewalk (Sumter St. to Bull St)	4	Project Complete

38 Laurel St Sidewalk (Gadsden St to Pulaski St)	4, 5	Project Complete
lame	District (s)	Status
9 Lincoln St Sidewalk (Heyward St to Whaley St)	5	Project Complete
0 Lyon St Sidewalk (Gervais St. to Washington St)	5	Project Complete
1 Maple St Sidewalk (Kirby St to Gervais St)	6	Project Complete
2 Mildred Ave Sidewalk (Westwood Ave to Duke Ave)	4	Project Complete
3 Pelham Dr Sidewalk (Gills Creek Pkwy to Garners Ferry Rd)	6	Project Complete
4 Pinehurst Rd Sidewalk (Harrison Rd to Forest Dr)	3	Project Complete
5 Royster St Sidewalk (Capers Avenue))	10	Project Complete
6 Senate St Sidewalk (Gladden St to King St)	5,6	Project Complete
7 Superior St Sidewalk (Marion Street)	5,10	Project Complete
8 Tryon St Sidewalk (Catawba Ave to Heyward St)	5	Project Complete
9 Veterans Rd Sidewalk (Garners Ferry Rd to Wormwood Dr)	11	Project Complete
0 Veterans Rd Sidewalk (Coachmaker Rd to Coatsdale Rd)	6, 11	Project Complete
1 Wayne St Sidewalk (Calhoun St to Laurel St)	4, 5	Project Complete
2 Wildwood Ave Sidewalk (Monticello Rd to Ridgewood Ave)	4	Project Complete
3 Wiley St Sidewalk (Superior St to Edisto Ave)	10	Project Complete
4 Windover St Sidewalk (Two Notch Rd to Belvedere Dr)	3	Project Complete
5 Broad River Rd Sidewalk (Lake Murray Blvd to Western Ln)	1	Unfunded in Referendum
6 Park St Sidewalk (Gervais St to Senate St)	5	Assigned to City

Issues and resolutions:

On August 1, 2019, County Council approved continuing project development, including construction, of all except for six sidewalks (currently with status of "Planning") within the Sidewalk Category. After construction begins on all other sidewalks, County will need to determine remaining available funding within the Sidewalk Category and make decisions regarding the remaining six.

SUNSET DR. SIDEWALK (ELMHURST RD TO RIVER DR)

Project 187 | District 04

SCOPE

Project consists of a 5 ft. wide sidewalk along the north side of Sunset Dr. from River Dr. to Elmhurst Rd.

SCDOT PIN: P029406

Project Length: 0.75 Mi.

District: 04

PM: Rasheed Muwwakkil, Sr.

Design: Mead & Hunt



SCHEDULE

ACTIVITY NAME	2017	2018	2019	2020	2021	2022
Design						
Right of Way						
Utilities						
Construction					-	

COST STATUS

PHASE	*2020 Q2 ESTIMATE	EXPENDED TO DATE
Personnel	\$34,721.10	\$35,806.20
Design	\$346,155.83	\$366,324.52
Right of Way	\$82,613.00	\$23,580.00
Construction	\$1,965,510.35	\$102,464.46

PUBLIC STATUS

Right-of-Way acquisition services are nearly complete. 95% Construction Plans were submitted to SCDOT on May 24, 2019. Awaiting SCDOT District Maintenance response regarding sanitary sewer outfall relocation.

Activities since last period:

Activities for next period: Get with OET to address remaining issues with sewer and drainage

Issues and resolutions: Catch basin cover SCDOT approval, sewer outfall, ROW finalizations

BIKEWAY PROGRAM – ROAD DIETS

Project 785 | District 02, 04, 05

SCOPE

Road Diets are projects where a four-lane road is restriped to create a two-lane road with a center turn lane; and sharrows, where vehicle and bike traffic share the road when there is not enough room for a bike lane. Originally, this project had six identified roads, but two were removed due to safety concerns and coordination with USC's bikeway planning program.

1 Calhoun St Bikeways (Wayne St to Harden St)	04	Deferred at 3/19/2019 Council Meeting
2 Columbiana Dr Bikeways (Lake Murray Blvd to Lexington County Line)	02	Removed from Program due to SCDOT design restrictions
3 Hampton St Bikeways (Pickens St to Harden St)	04	Deferred at 3/19/2019 Council Meeting
4 Pendleton St Bikeways (Lincoln St to Marion St)	04, 05	Funding provided to USC
5 Pickens St Bikeways (Washington St to Rosewood Dr)	04, 05	
6 Pickens St/Washington St/Wayne St Bikeways (Hampton St (west) to Hampton St (east))	04, 05	

BIKEWAY PROGRAM - RESTRIPING

Project 787 | District 02, 03, 04, 05, 06, 07, 08, 10, 11

Name	Comments
1 Alpine Rd Bike Lanes (Two Notch Rd to Percival Rd)	Included in project 146- Alpine Rd. Sidewalk
2 Beltline Blvd Bikeways (Forest Dr to Valley Rd)	Removed from program by SCDOT due to design restrictions.
3 Beltline Blvd Bikeways (Rosewood Dr to Devine St)	Combine with future SCDOT Resurfacing Project. SCDOT to construct.
4 Beltline Blvd/Colonial Dr/Farrow Rd Bikeways (Harden St to Academy St)	Removed from program by SCDOT due to design restrictions.
5 Beltline Blvd/Devine St Bikeways (Rosewood Dr to	Combine with future SCDOT Resurfacing Project. SCDOT to
Chateau Dr)	construct.
6 Blossom St Bikeways (Assembly St to Sumter St)	Removed from program by SCDOT due to design restrictions.
7 Blossom St Bikeways (Huger St to Assembly St)	SCDOT to replace Blossom St. bridge over RR. SCDOT to construct.
8 Blythewood Rd Bikeways (Winnsboro Rd to Main St)	A segment is included as a part of project 273- Blythewood Rd. Widening
9 Broad River Rd Bikeways (Bush River Rd to Greystone	Removed from program by SCDOT due to design restrictions.
Blvd)	
10 Broad River Rd Bike Lanes (Greystone Blvd to Broad	Removed from program by SCDOT due to design restrictions.
River Bridge)	
11 Bull St Bikeways (Elmwood Ave to Victoria St)	Removed from program by SCDOT due to design restrictions.
12 Clemson Rd Bikeways (Brook Hollow Dr to Summit Pky)	Combine with future SCDOT Resurfacing Project. SCDOT to construct.
13 Clemson Rd Bikeways (Longtown Rd to Brook Hollow	Combine with future SCDOT Resurfacing Project. SCDOT to
Dr)	construct.
14 College St Bikeways (Lincoln St to Sumter St)	Funding provided to USC
15 Decker Blvd/Parklane Rd/Two Notch Rd Bikeways (Two Notch Rd to Percival Rd)	Removed from program by SCDOT due to design restrictions
16 Garners Ferry Rd Bikeways (Rosewood Dr to True St)	Removed from program by SCDOT due to design restrictions.
17 Huger St Bikeways (Blossom St to Gervais St)	Removed from program by SCDOT due to design restrictions.
18 Leesburg Rd Bikeways (Garners Ferry Rd to Semmes Rd)	SCDOT widening with bike lanes from Fairmont to Semmes.
19 Lincoln St Bikeways (Blossom St to Lady St)	Removed from program by SCDOT due to design restrictions.
20 Main St Bikeways (Pendleton St to Whaley St)	Funding provided to USC
21 Oneil Ct Bikeways (Decker Blvd to Parklane Rd)	Completed by SCDOT.
22 Rosewood Dr Bikeways (Bluff Rd to Garners Ferry Rd)	Removed from program by SCDOT due to design restrictions.
23 Shop Rd Bikeways (Beltline Blvd to Pineview Dr)	Removed from program by SCDOT due to design restrictions.
24 Sumter St Bikeways (Washington St to Senate St)	Removed from program by SCDOT due to design restrictions.
25 Whaley St Bike Lanes (Lincoln St to Pickens St)	Restripe from Main to Pickens.
26 Wheat St Bikeways (Harden St to King St)	Removed from program by SCDOT due to design restrictions

BIKEWAY PROGRAM – SHARED USE PATHS

Project 786 | District 02, 03, 04, 05, 07, 08, 09, 10

SCOPE

Shared Use Paths are paths over 5 feet wide used for bicyclists and pedestrians. Eight projects were identified in the 2012 Referendum. In 2019, Council voted to remove SUPs from future projects, so these projects listed below will focus on bikeway installation.

Project	<u>t</u>	<u>District</u>	<u>Status</u>
1.	Assembly St Bikeways (Blossom to Rosewood)	10	Concept Report Prepared
2.	Assembly St Bikeways (Blossom to Rosewood)	05, 10	Concept Report Prepared
3.	Broad River Rd. Bikeways (Harbison to Bush River)	02, 04, 05	Planning Phase
4.	Broad River\Lake Murray Blvd (I-26 to Harbison)	02	Planning Phase
5.	Clemson Rd Bikeways (Summit Pkwy to Percival)	08, 09, 10	Portion incl. in Clemson Widening
6.	Colonial Dr. Bikeways (Bull to Slighs)	04	Planning Phase
7.	Dutchman Blvd Bikeways (Broad River to Lake Murray)	02	Rem. Due to Development
8.	Polo Rd. Bikeways (Two Notch to 640' S. of Mallet Hill)	08, 09, 10	Incl. in Polo Rd. Widening
9.	Two Notch Rd Bikeways (Alpine to Spears Creek Church) 03, 07, 08, 09	Planning Phase

PEDESTRIAN IMPROVEMENT PROJECTS - Project 767

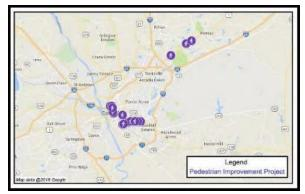
SCOPE

The following improvements are proposed to be made to these intersections: (1) Installation of ADA compliant handicap ramps where none currently exist and replacement of existing handicap ramps which are in a state of disrepair and/or do not meet standards; (2) Installation of pedestrian signal appurtenances with push buttons; (3) Installation or replacement of detectable warning surfaces; and (4) Installation or replacement of crosswalks.

PM: Kim Toney

Design: Mead & Hunt

Construction: AOS Specialty



Name	District(s)	Status
1 Assembly St and Calhoun St Pedestrian Improvements	04	Construction Complete
2 Assembly St and Gervais St Pedestrian Improvements	04, 05	Construction Complete
3 Assembly St and Laurel St Pedestrian Improvements	04	Construction Complete
4 Assembly St and Washington St Pedestrian Improvements	04,05	Construction Complete
5 Blossom St and Saluda Ave Pedestrian Improvements	05	Construction Complete
6 Elmwood Ave and Park St Pedestrian Improvements	04	Construction Complete
7 Main St and Calhoun St Pedestrian Improvements	04	Construction Complete
8 Rosewood Dr and Beltline Blvd Pedestrian Improvements	05, 06	Construction Complete
9 Rosewood Dr and Harden St Pedestrian Improvements	05	Construction Complete
10 Rosewood Dr and Holly St Pedestrian Improvements	05	Construction Complete
11 Rosewood Dr and Marion St Pedestrian Improvements	05,10	Construction Complete
12 Rosewood Dr and Ott Rd Pedestrian Improvements	05	Construction Complete
13 Rosewood Dr and Pickens St Pedestrian Improvements	05, 10	Construction Complete
14 Two Notch Rd and Brickyard Rd Pedestrian Improvements	08, 09	Construction Complete
15 Two Notch Rd and Maingate Dr/Windsor Lake Blvd Pedestrian Improvements	03	Construction Complete
16 Two Notch Rd and Sparkleberry Ln Pedestrian Improvements	09	Construction Complete

COST STATUS

PHASE	*2020 Q2 ESTIMATE	EXPENDED TO DATE
Personnel	\$57,655.76	\$30,860.24
Design	\$38,282.87	\$28,282.87
Construction	\$1,040,141.43	\$521,943.25

PUBLIC STATUS - Construction is complete. Waiting on approval of change order for price adjustments based on final quantities. Once this is done, the project can be closed out.

DIRT ROAD PAVING PACKAGE "G" - Project 588

SCOPE

The work consists of complete sitework and traffic control including, but not limited to: clearing and grubbing, demolition, unclassified excavation, borrow excavation, sub-base, earth base and aggregate base courses, hot mix asphalt, pavement markings, signage, storm drainage piping and structures, grassing and erosion control measures located within Richland County.

Project Length: 0.55 Mi

District: 02

PM: Jeff McNesby

Construction: McClam & Assoc.

Name

1 Della Mae Court
2 La Brew Drive
3 London Avenue

Construction Complete Construction Complete Construction Complete

COST STATUS

PHASE	*2020 Q2 ESTIMATE	EXPENDED TO DATE
Personnel	\$80,000.00	\$27,559.43
Util\Const.	\$773,647.50	\$711,807.27

PUBLIC STATUS - All roads are substantially complete.

Activities since last period: Final walkthrough completed

Activities for next period: Project Closeout



DIRT ROAD PAVING PACKAGE "H" - Project 719

SCOPE

The work consists of complete sitework and traffic control including, but not limited to: clearing and grubbing, demolition, unclassified excavation, borrow excavation, sub-base, earth base and aggregate base courses, hot mix asphalt, pavement markings, signage, storm drainage piping and structures, grassing and erosion control measures located within Richland County.

Project Length: 0.54 Mi

District: 02, 04, 07, 10

PM: Jeff McNesby

Construction: McClam & Assoc.



Name

1 Minger Road
2 W Miriam Avenue
3 S Hask Jacobs Road
4 Net Dean Road

COST STATUS

PHASE	*2020 Q2 ESTIMATE	EXPENDED TO DATE
Personnel	\$180,000.00	\$13,438.99
Util\Const.	\$912,484.03	\$796,795.97

PUBLIC STATUS - All roads are substantially complete.

Activities since last period: Final walkthrough completed in April 2020

Activities for next period: Project Closeout

Issues and resolutions:

Construction Complete Construction Complete Construction Complete Construction Complete

DIRT ROAD PAVING PACKAGE "I" - Project 747

SCOPE

The work consists of complete sitework and traffic control including, but not limited to: clearing and grubbing, demolition, unclassified excavation, borrow excavation, sub-base, earth base and aggregate base courses, hot mix asphalt, pavement markings, signage, storm drainage piping and structures, grassing and erosion control measures located within Richland County.

Project Length: 1.23 Mi

District: 01, 03, 05, 10, 11

PM: Jeff McNesby

Construction: R & T Grading, Inc.



Name	District(s)	Status
1 Amick Dr	01	Construction Complete
2 Cadia Dr	03	Construction Complete
3 Julian Addy Cir	01	Construction Complete
4 Howard Coogler Rd	01	Construction Complete
5 Manus Rd	01	Construction Complete
6 Meadow Ln	11	Construction Complete
7 SE Sedgewood Rd	11	Construction Complete

COST STATUS

PHASE	*2020 Q2 ESTIMATE	EXPENDED TO DATE
Personnel	\$95,281.18	\$3,185.25
Util\Const.	\$1,008,073.33	\$752,305.10

PUBLIC STATUS - All roads are substantially complete.

Activities since last period: Final walkthrough completed in April 2020

Activities for next period: Project Closeout

DIRT ROAD PAVING PACKAGE "J" - Project 771

SCOPE

The work consists of complete sitework and traffic control including, but not limited to: clearing and grubbing, demolition, unclassified excavation, borrow excavation, sub-base, earth base and aggregate base courses, hot mix asphalt, pavement markings, signage, storm drainage piping and structures, grassing and erosion control measures located within Richland County.

Project Length: 0.81 Mi

District: 01, 03, 05, 10

PM: Jeff McNesby

Construction: Cherokee, Inc.



Name	District(s)	Status
1 Ehrlich St	10	Construction Complete
2 Hall St	03	Construction Complete
3 Haven Cir	01	Construction Phase
4 Mrs Mack's Rd	01	Construction Complete
5 Summer Haven Dr	01	Construction Complete
6 Youngs Chapel Church Rd	05	Construction Complete

COST STATUS

PHASE	*2020 Q2 ESTIMATE	EXPENDED TO DATE
Personnel	\$2,750.00	\$1,959.94
Util\Const.	\$926,765.57	\$441,513.92

PUBLIC STATUS – All roads substantially complete except Haven Cir.

Activities since last period: Construction completed on all roads except Haven Cir

Activities for next period: Finalize drainage installation and pave Haven Cir.

DIRT ROAD PAVING PACKAGE "K" - Project 788

SCOPE

The work consists of complete sitework and traffic control including, but not limited to: clearing and grubbing, demolition, unclassified excavation, borrow excavation, sub-base, earth base and aggregate base courses, hot mix asphalt, pavement markings, signage, storm drainage piping and structures, grassing and erosion control measures located within Richland County.

Project Length: 1.86 Mi

District: 10, 11

PM: Jeff McNesby



Name	District	Status
1 Robert James Rd	10	Ready for advertisement
2 Rocky Rd	11	Ready for advertisement
3 Barkley Rd	11	Ready for advertisement
4 South Dr	10	Ready for advertisement
5 Summer Haven Dr	01	Ready for advertisement

PUBLIC STATUS - Project relaunched per Council's direction

Activities since last period: Summer Haven Dr. Ph. 2 will possibly be added to package

Activities for next period: Finalize construction package

DIRT ROAD PAVING PROJECTS YEARS 1 & 2 - Project 331

SCOPE

The work consists of complete sitework and traffic control including, but not limited to: clearing and grubbing, demolition, unclassified excavation, borrow excavation, sub-base, earth base and aggregate base courses, hot mix asphalt, pavement markings, signage, storm drainage piping and structures, grassing and erosion control measures located within Richland County.

Project Length: 8.47 Mi District: 01, 02, 07, 08, 09, 10, 11

PM: Jeff McNesby Design: TBD

Road	District	Road	District
1. Ashbury St	07	13. Ollie Daily Rd	01
2. Country Place Ln	10	14. Ravenbrook Rd	10
3. Dry Branch Way	10	15. Robert McKenzie Rd	10
4. Entzminger Rd	02	16. Rockerfella Ln	07
5. Goodwin Way	10	17. Sandhill Estates Rd	10
6. Grant Rd	11	18. Sassafras Rd	07
7. Jackson Rd	10	19. Smith Myers Rd	10
8. Ken Webber Rd	01	20. Smithcreek Rd	10
9. Lacaya Rd	02	21. South Scott Rd	10
10. Larger St	07	22. Spring Creek Rd	10
11. Nathan Ridge Ln	10	23. Taylor Arch Rd	10
12. Old Palmetto Cir	10	24. Twin Ponds Rd	02
		25. Sara Matthews Rd	07

PUBLIC STATUS - Consent\denial comments received from property owners along 21 roads

Activities since last period: Staff reviewed consent\denial forms for these 21 roads

Activities for next period: Present consent\denial redo findings to Council

DIRT ROAD PAVING PROJECTS YEARS 3 & 4 - Project 417

SCOPE

The work consists of complete sitework and traffic control including, but not limited to: clearing and grubbing, demolition, unclassified excavation, borrow excavation, sub-base, earth base and aggregate base courses, hot mix asphalt, pavement markings, signage, storm drainage piping and structures, grassing and erosion control measures located within Richland County.

Project Length: 10.72 Mi District: 01, 02, 07, 08, 09, 10, 11

PM: Jeff McNesby Design: TBD

Road		District	Road	District
1.	Bow String Rd	09	12. Pilgrim Church Rd	07
2.	Cornell Adams Run	11	13. Rosa Dowdy Ln	10
3.	Davis Smith Rd	07	14. Sam Dubard Rd	07
4.	Dogwood Shores Ln	11	15. Sandy St	09
5.	Faust St	03	16. Snow Rd	07
6.	Governor Pond Rd	07	17. Stone House Rd	01
7.	H L Clarkson Rd	10	18. Tall Oaks Dr	01
8.	High Valley Trl	07	19. Vallenga Rd	09
9.	Lake Dogwood Cir S	11	20. Wessinger Ln	07
10.	Maggie Hipp Rd	02	21. Wider Rd	11
11.	Melton Rd	09	22. Wilson McCoy Rd	10

PUBLIC STATUS - Council directed staff to relaunch projects

Activities since last period:

Activities for next period: Staff to meet with design consultants to relaunch projects

RESURFACING PACKAGE "P" - Project 765

SCOPE

Scope includes concrete pavement patching, cleaning and resealing of joints, and routing, cleaning and sealing of random cracks in pavements of approximately 3.05 miles of roadway (24 roads) and the milling, full depth patching, and/or resurfacing of approximately 9.42 miles of asphalt roadway (57 roads).

Project Length: 12.47 Mi

District: 01, 02, 07, 08, 09, 10, 11

PM: Rasheed Muwwakkil, Sr.

Construction: Palmetto Corp. of Conway



Name	District(s)	Status	Name	District(s)	Status	Name	District(s)	Status
1 W Ashford Court	01	Complete	28 Arborland Court	02	Complete	55 Grayside Road	01	Complete
2 Billsdale Court	01	Complete	29 Ashleys Place	11	Complete	56 Grey Oak Lane	02	Complete
3 Billsdale Road	01	Complete	30 Azalea Circle	02	Complete	57 Greys Court	11	Complete
4 Bradford Lane	09	Complete	31 Ballentine Point Rd	01	Complete	58 Hawks Ridge Lane	01	Complete
5 Chadford Road	01	Complete	32 Battery Road	01	Complete	59 Jadetree Court	11	Complete
6 Crossthorn Road	01	Complete	33 Bedford Way	11	Complete	60 Key Road	10	Complete
7 Dowgate Hill Court	08	Complete	34 Bent Oak Court	07	Complete	61 Kristyben Court	01	Complete
8 Falmouth Rise Road	08	Complete	35 Berkeley Forest Ct	11	Complete	62 Lely Court	01	Complete
9 Hampstead Court	08	Complete	36 Birchbark Court	08	Complete	63 Maid Lynn Court	01	Complete
10 Ixworth Green	08	Complete	37 Blackburn Road	01	Complete	64 North Palace Court	02	Complete
11 Lambeth Walk	08	Complete	38 Blue Bird Trail	01	Complete	65 Oak Knoll Drive	02	Complete
12 Lyne Cove Court	01	Complete	39 Bonbon Lane	07	Complete	66 Oakleaf Circle	02	Complete
13 Newgate End	08	Complete	40 Boulters Lock Road	01	Complete	67 Old Garners Ferry	11	Complete
14 Oak Hampton Road	01	Complete	41 Bronlow Drive	01	Complete	68 Old Tree Court	02	Complete
15 Polo Ridge Circle	08, 09	Complete	42 Brook Hollow Drive	08	Complete	69 Padgett Woods Blvd	11	Complete
16 Rainsborough Way	08	Complete	43 Carolee Court	01	Complete	70 Penningail Court	01	Complete
17 Ramsbury Court	01	Complete	44 Cavendish Court	01	Complete	71 Raintree Drive	01	Complete
18 South Brick Road	08	Complete	45 Clouser Drive	01	Complete	72 Ramblewood Drive	11	Complete
19 Trinity Three Circle	01	Complete	46 Craven Arms Court	01	Complete	73 Regents Court	11	Complete
20 Trinity Three Court	01	Complete	47 Evelyn Court	02	Complete	74 Ridgetop Court	09	Complete
21 Trinity Three Road	01	Complete	48 Exton Shore Drive	11	Complete	75 Riverwalk Court	02	Complete
22 Upton Grey Court	01	Complete	49 Falbrook Court	01	Complete	76 Southhampton Dr	01	Complete
23 Upton Grey Road	01	Complete	50 Fincastle Avenue	10	Complete	77 Spring Hope Road	10	Complete
24 Wells Garden Court	01	Complete	51 Garland Street	10	Complete	78 Sugar Pine Court	09	Complete
25 Westport Drive	09	Complete	52 Gidding Court	01	Complete	79 Sutton Way	01	Complete
26 Anna B Lane	01	Complete	53 Gowham Court	01	Complete	80 Warly Court	07	Complete
27 Arborgate Court	02	Complete	54 Grantham Circle	01	Complete	81 Wheatstone	08	Complete

COST STATUS

PHASE	*2020 Q2 ESTIMATE	EXPENDED TO DATE
Personnel	\$380,000.00	\$73,284.88
Util\Const.	\$3,477,238.39	\$2,743,470.48

PUBLIC STATUS – The project is substantially completed. The asphalt roads have been inspected.

Activities since last period: Inspection of the asphalt roads complete and punchlist provided to the contractor.

Activities for next period: Conduct the inspection of concrete roads and identify any deficiencies.

RESURFACING PACKAGE "Q" - Project 770

SCOPE

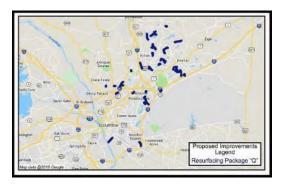
Milling, full depth patching, and/or resurfacing of approximately 16.74 miles of roadway located within Richland County.

Project Length: 16.74 Mi

District: 02, 03, 07, 08, 09, 10, 11

PM: Rasheed Muwwakkil, Sr.

Construction: Palmetto Corp. of Conway



Name	District	Status	Name	District	Status	Name	District	Status
1 Almeda Drive	08	Complete	19 Hillvale Court	07	Complete	37 S Brighton Road	10	Complete
2 Ashley Brook Court	08	Complete	20 Hillvale Drive	07	Construction	38 Savannah Drive	07	Complete
3 Ashley Crest Drive	07	Complete	21 Holly Ridge Court	07	Complete	39 Shallow Brook Drive	09	Complete
4 Athena Drive	08	Complete	22 Holly Ridge Lane	07	Complete	40 Shallow Pond Road	08	Complete
5 Bombing Range Road	09	Complete	23 Humble Drive	08	Complete	41 Siegfried Lane	09	Complete
6 Bradbury Drive	07	Complete	24 Huntcliff Court	09	Complete	42 Sommerset Drive	08	Complete
7 Brickingham Way	08	Complete	25 Longtown Road W	07, 09	Complete	43 Springsdans Lane	09	Complete
8 Briercliff Drive	07	Complete	26 Lost Tree Drive	08	Complete	44 Sprott Street	03	Complete
9 Carriage House Road	08	Complete	27 Meadowlake Court	07	Complete	45 Stafford Road	10	Complete
10 Centeridge Drive	10	Complete	28 N Chateau Drive	08	Complete	46 Summer Vale Court	07	Complete
11 Clover Bay Drive	07	Complete	29 Norse Way	09	Complete	47 Tea Olive Road	09	Complete
12 Cokesbury Drive	03	Complete	30 Oakmist Way	02	Complete	48 Viking Drive	09	Complete
13 Columbia Club Drive E	09	Complete	31 Old Iron Road	10	Complete	49 Wales Road	03	Complete
14 Decker Boulevard	08	Complete	32 Olde Springs Road	07	Complete	50 Watson Way	09	Complete
15 Decker Park Road	08	Complete	33 Petworth Court	07	Complete	51 Whitehurst Way	07	Complete
16 Foxfield Lane	09	Complete	34 Petworth Drive	07	Complete	52 Woodlands Village	09	Complete
17 Glen Green Drive	07	Complete	35 Rockwood Road	11	Complete	-		
18 Glenshire Drive	07	Complete	36 Rosewood Drive	10	Complete			

COST STATUS

PHASE	*2020 Q2 ESTIMATE	EXPENDED TO DATE
Personnel	\$322,387.45	\$15,098.75
Design	\$375,000.00	\$375,000.00
Util\Const.	\$4,341,103.87	\$3,890,636.55

PUBLIC STATUS – The project has been substantially completed except for Hillvale Dr.

Activities since last period: Completed resurfacing all roads, except for Hillvale Dr. Activities for next period: Resurface Hillvale Dr. Conduct final walk through and close out project. Issues and resolutions: Waiting on the City of Columbia to complete repairs on Hillvale Dr.

TRANSPORTATION IMPROVEMENT CONTRACT 1 - Project 658

SCOPE

The Transportation Improvement Contract 1 includes Resurfacing, Dirt Road Paving and Sidewalk projects. Resurfacing scope: milling, full depth cement stabilization, and/or resurfacing of 21 roads. Sidewalk scope: installation of a 5-foot-wide concrete sidewalk along Capers Avenue. Dirt Roads scope: asphalt paving of 16 dirt roads.

Project Length: 8.50 Mi

PM: Kim Toney

Construction: Palmetto Corp. of Conway



Name	District(s)	Status	Name	District(s)	Status
1 Capers Ave Sidewalk	05	Construction Complete	20 Arborgate Circle Resurfacing	02	Construction Complete
2 Cedar Lake Road Resurfacing	07	Construction Complete	21 Beatty Downs Road Resurfacing	02	Construction Complete
3 Montreat Court Resurfacing	11	Construction Complete	22 Bentwood Court Resurfacing	09	
4 Amenity Ct Dirt Road Paving	01	Construction Complete	23 Calico Circle Resurfacing	02	Construction Complete
5 Archer Ave Dirt Road Paving	09	Construction Complete	24 Calico Lane Resurfacing	02	Construction Complete
6 Cabin Cove Rd Dirt Road Paving	01	Construction Complete	25 Frontier Road Resurfacing	02	Construction Complete
7 Deloach Dr Dirt Road Paving	11	Construction Complete	26 Gatlin Court Resurfacing	11	Construction Complete
8 Hattie Rd Dirt Road Paving	07	Construction Complete	27 Gatlin Drive Resurfacing	11	Construction Complete
9 Jeter St Dirt Road Paving	07	Construction Complete	28 Harwood Drive Resurfacing	11	Construction Complete
10 Miller Rd Dirt Road Paving	01	Construction Complete	29 Hickory Ridge Drive Resurfacing	10	Construction Complete
11 Nassau Dr Dirt Road Paving	09	Construction Complete	30 Irish Court Resurfacing	07	Construction Complete
12 Normandy Rd Dirt Road Paving	05	Construction Complete	31 Old Well Road Resurfacing	01	Construction Complete
13 Paul Rd Dirt Road Paving	02	Construction Complete	32 Padgett Road Resurfacing	11	Construction Complete
14 Pringle Rd Dirt Road Paving	11	Construction Complete	33 Parkingson Drive Resurfacing	03	Construction Complete
15 Robert James Rd Dirt Rd Paving	10	Construction Complete	34 Powers Court Resurfacing	11	Construction Complete
16 Shady Grove Church Rd Dirt Rd	01	Construction Complete	35 Sherry Court Resurfacing	03	Construction Complete
17 Tuck Ct Dirt Road Paving	09	Construction Complete	36 Stoopwood Court Resurfacing	02	Construction Complete
18 Tucker Town Ct Dirt Rd Paving	10	Construction Complete	37 Summit Parkway Resurfacing	08	Construction Complete
19 Westchester Ave Dirt Rd Paving	09	Construction Complete	38 W Ashford Way Resurfacing	01	Construction Complete

COST STATUS

PHASE	*2020 Q2 ESTIMATE	EXPENDED TO DATE
Personnel	\$440,000.00	\$406,020.00
Util\Const.	\$6,809,245.33	\$5,048,296.36

Activities since last period: Activities for next period: Issues and resolutions:

PUBLIC STATUS -

RESURFACING PACKAGE "R" - Project 783

SCOPE

Milling, full depth patching, and/or resurfacing of approximately 12.02 miles of roadway located within Richland County.

Project Length: 12.02 Mi

PM: Rasheed Muwwakkil, Sr.



Name	District(s	s) Status	Name	District(s)	Status
<u>1.</u> Ashleys Place	11	Construction Phase	24. Osbourne Ln	01	Construction Phase
2. Averill Lane	01	Construction Phase	25. Padgett Woods Blvd.	11	Construction Phase
3. Bedford Way	11	Construction Phase	26. Pear Tree Circle	11	Construction Phase
<u>4.</u> Belk Court	02	Construction Phase	27. Prince Charles Ct	11	Construction Phase
5. Bent Oak Court	07	Construction Phase	28. Radcot Ct	08	Construction Phase
6. Berkeley Forest Court	11	Construction Phase	29. Ragsdale Dr	11	Construction Phase
7. Berkeley Forest Drive	11	Construction Phase	30. Raintree Ct	11	Construction Phase
8. Bronlow Drive	01	Construction Phase	31. Raintree Ln	11	Construction Phase
<u>9.</u> Bucktail Way	01	Construction Phase	32. Ramblewood Dr	11	Construction Phase
10. Candlewood Drive	11	Construction Phase	33. Redington Way	01	Construction Phase
11. Cardington Drive	11	Construction Phase	34. Regents Ct	11	Construction Phase
12. Carolina Pines Drive	02	Construction Phase	35. Salusbury Ln	08	Construction Phase
<u>13.</u> Exton Shore Drive	11	Construction Phase	36 Spring Hope Rd	10	Construction Phase
<u>14.</u> Falbrook Court	01	Construction Phase	37. Staffwood Ct	01	Construction Phase
<u>15.</u> Flowerwood Drive	11	Construction Phase	38. Staffwood Dr	01	Construction Phase
<u>16.</u> Greys Court	11	Construction Phase	39. Stonemede Dr	01	Construction Phase
<u>17.</u> Jadetree Court	11	Construction Phase	40. Ventura Ct	08	Construction Phase
<u>18.</u> Kildare Drive	11	Construction Phase	41. W Royal Tower Dr	01	Construction Phase
19. Mountainbrook Drive	11	Construction Phase	42. Winding Creek Lane	08	Construction Phase
20. Muirfield Court W	09	Construction Phase	43. Woodhouse Ct	01	Construction Phase
21. N Royal Tower Drive	01	Construction Phase	44. Woodlands Ct	09	Construction Ph
22. Northpoint Boulevard	02	Construction Phase	45. Wyncliff Ct	01	Construction Phase
23. Oak Knoll Drive	02	Construction Phase			

PUBLIC STATUS – This is a draft list and some of these roads were paved in previous packages.

Activities since last period:

Activities for next period: Finalize the road list and prepare the bid package Issues and resolutions:

May 2020

COMPLETED PROJECTS

Widen	ing		Length (miles)	District	Referendum	¹ Expended	² Substantial Completion
425	Bluff Rd Widening Phase 1	1	0.50	10	\$7,752,371.79	\$9,724,497.79	Aug-2017
	Widening Total	1	0.50		\$7,752,371.79	\$9,724,497.79	
Inters	ection	Project Count	Length (miles)	District	Referendum	¹ Expended	² Substantial Completion
292	Broad River Rd. and Rushmore Rd. Intersection	1		02	\$3,700,000.00	\$1,196,893.20	Jul-2016
294	Clemson Rd. and Rhame Rd./North Springs Rd. Intersection	1		08,09	\$3,500,000.00	\$3,852,225.29	Aug-2017
296	Farrow Rd. and Pisgah Church Rd. Intersection	1		07	\$3,600,000.00	\$2,068,722.09	Jul-2018
299	Kennerly Rd. and Coogler Rd./Steeple Ridge Rd. Intersection	1		01	\$1,900,000.00	\$2,598,628.78	Dec-2016
302	North Springs Rd. and Risdon Way Intersection	1		08,09	\$1,800,000.00	\$1,883,942.69	Dec-2016
304	Summit Pkwy and Summit Ridge Dr Intersection	1		08,09	\$500,000.00	\$1,407,818.76	Jul-2016
305	Wilson Blvd. and Killian Rd. Intersection	1		07	\$2,600,000.00	\$404.80	
306	Wilson Blvd. and Pisgah Church Rd. Intersection	1		07	\$3,600,000.00	\$404.81	
	Intersection Total	8	0		\$21,200,000.00	\$13,009,040.42	

Specia		Project Count	Length (miles)	District	Referendum	¹ Expended	² Substantial Completion
289	Riverbanks Zoo Transportation-Related Projects 1	1		05	\$4,000,000.00	\$3,345,525.21	Aug-2016
290	Shop Road Extension Phase 1	1	1.00	10	<u>\$71,800,000.00</u>	\$32,446,865.66	Jul-2019
	Special Total	2	1.00		\$75,800,000.00	\$35,792,390.87	
Neight	oorhood Improvement	Project Count	Length (miles)	District	Referendum	¹ Expended	² Substantial Completion
327	Candlewood Neighborhood Improvements	3			\$1,850,000.00	\$819,670.00	pending
759	Athena Drive Sidewalk (Harrington Dr. to Arcola Dr.)	1	0.06	08			
761	Green Springs Drive Sidewalk (Arcola Dr. to Seton Hall Dr.)	1	0.45	08			
762	Harrington Drive Sidewalk (North Springs Rd. to Athena Dr.)	1	0.44	08			
	Neighborhood Improvement Total	3	0.95		\$1,850,000.00	\$819,670.00	
Innovis	a	Project Count	Length (miles)	District	Referendum	¹ Expended	² Substantial Completion
319	Innovista Transportation Related Projects 1 - Greene Street Phase 1	1	0.70	05	\$18,200,000.00 \$	\$17,897,970.34	Dec-2016
	Innovista Total	1	0.70		\$18,200,000.00	\$17,897,970.34	
Greenwa	ау	Project Count	Length (miles)	District	Referendum	•	² Substantial Completion
Page 66							

139	Lincoln Tunnel Greenway	1	0.60	04, 05	\$892,739.00	\$1,512,060.93	Jul-2016
	Greenway Total	1	0.60		\$892,739.00	\$1,512,060.93	
Sidewal	k	Project Count	Length (miles)	District	Referendum	¹ Expended	² Substantial Completion
413	2015 Sidewalk Package "S1"	2	0.24		\$452,391.00	\$143,492.06	May-2016
194	Wildwood Ave Sidewalk (Monticello Rd to Ridgewood Ave)		0.14	04			
196	Windover St Sidewalk (Two Notch Rd to Belvedere Dr)		0.10	03			
414	2015 Sidewalk Package "S2"	2	0.14		\$284,038.00	\$194,348.71	Aug-2016
174	Maple St Sidewalk (Kirby St to Gervais St)		0.06	06			
175	Mildred Ave Sidewalk (Westwood Ave to Duke Ave)		0.08	04			
415	2015 Sidewalk Package "S3"	2	0.43		\$1,166,827.00) \$313,136.25	Jul-2017
160	Franklin St Sidewalk (Bull St to N. Main St)		0.30	04			
166	Jefferson St Sidewalk (Bull St to Marion St)		0.13	04			
441	2015 Sidewalk Package "S4"	1	0.16		\$280 <i>,</i> 896.00	\$97,372.71	Aug-2016
195	Wiley St Sidewalk (Superior St to Edisto Ave)		0.16	10			
420	Previously Completed Sidewalk Projects	15	4.63		\$4,840,750.00)	
148	Blossom St Sidewalk (Williams St to Huger St)		0.10	05			
149	Blythewood Rd Sidewalk (I-77 to Main St)		0.54	02			
151	Broad River Rd Sidewalk (Greystone Blvd to Broad River Bridge)		0.48	04, 05			
154	Calhoun St Sidewalk (Gadsden St to Wayne St)		0.10	04			
157	Colonial Dr Sidewalk (Harden St to Academy St)		0.37	04			
158	Columbiana Dr Sidewalk (Lex. County Line to Lake Murray Blvd)		0.98	02			
161	Gervais St Sidewalk (450' west of Gist St to Gist St)		0.05	05			
162	Gervais St Sidewalk (Gist St to Huger St)		0.19	05			
168	Laurel St Sidewalk (Gadsden St to Pulaski St)		0.20	04, 05			
170	Lincoln St Sidewalk (Heyward St to Whaley St)		0.11	05			
172	Lyon St Sidewalk (Gervais St to Washington St)		0.21	05			
179	Pinehurst Sidewalk (Harrison Road to Forest Drive)		0.70	03			
191	Veterans Sidewalk (Coachmaker Road to Coatsdale Road)		0.06	06, 11			
192	Veterans Sidewalk (Garners Ferry Rd to Wormwood Dr)		0.34	11			
193	Wayne St Sidewalk (Calhoun St to Laurel St)		0.20	04, 05			
442	Sidewalk Package "S5"	1	0.26		\$476,230.00	\$133,538.98	Mar-2017
184	Senate St Sidewalk (Gladden St to Kings St)		0.26	05,06			

718	Sidewalk Package "S7"		3	0.75			\$1,880,076.00	\$181,606.42	Nov-2018
150	Bratton St Sidewalk (King St to Fairview (previously to Ma	ole))	C	0.15		05	<i>+</i> _) 000) 0 , 0100	<i>+</i>	
163	Grand St Sidewalk (Shealy St to Hydrick St)			0.46		04			
188	Marion St Sidewalk (Dreher to Crestwood - previously Heyward/Marion/Superior/Holt)			0.14	(05, 10			
745	Sidewalk Package "S8"		2	0.16			\$701,220.00	\$113,209.52	Feb-2019
L77	Pelham Dr Sidewalk (Gills Creek Parkway to Garners Ferry	Rd)		0.09		06			
189	Tryon St Sidewalk (Catawba St to Heyward St)			0.07		05			
766	Sidewalk Package "S9"		1	0.33			\$92,891.00	\$193,406.14	Jul-2019
167	Koon Road Sidewalk (Malinda Road to Farmview Street)			0.33		03			
182	Capers Ave Sidewalk (S. Ravenel to S. Ott) (previously Royst	er St)	1	0.11	_	05	\$95,357.00	\$58,038.81	Feb-2019
	Sidewalk Total		30	7.21			\$10,270,676.00	\$1,428,149.60	
Bikew	/ay		Project Count	Length (miles)		District	Referendum	¹ Expended	² Substanti Completic
	wo Notch Rd Bikeways (Head St to Albritton Rd - previously Beltline to Parklane)	1		3.50	03	\$	2,435,039.00		
	D'Neil Court Bikeway	1	1.35		03, 08	s Ś	85,675.00		
	Previously Completed Bikeway Projects	5	1.93		,		393,706.00		
	Blossom St Bikeways (Williams St to Huger St)	-	0.10		05	7 -			
	Greene St Bikeways (Assembly St to 350' west of Lincoln St)		0.27		05				
	Main St Bikeways (Elmwood Ave to Sunset Dr)		1.20		04				
270 \	Wheat St Bikeways (Sumter St to Assembly St)		0.19		05				
	Bikeway Total	7					\$2,914,420.00	\$0.00	
Pedes	trian Improvement		Project Count	Length (miles)		District	Referendum	¹ Expended	² Substanti Completio
106 B	road River Rd and Bush River Rd Pedestrian Improvements	1			04, 05	5 \$	94,536.00		
107 D	evine St and Harden St/Santee Ave Pedestrian	1			05	ç	94,536.00		
108 E	Imwood Ave and Bull St Pedestrian Improvements	1			04	ç	94,536.00		
110 H	arden St and Gervais St Pedestrian Improvements	1			04, 05	5 \$	94,536.00		
	uger St and Blossom St Pedestrian Improvements	1			05		94,536.00		
	uger St and Gervais St Pedestrian Improvements	1			05		94,536.00		
	uger St and Greene St Pedestrian Improvements	1			05		94,536.00		
	uger St and Lady St Pedestrian Improvements	1			05		94,536.00		
	Iain St and Elmwood Ave Pedestrian Improvements	1			04	ç	94,536.00		
	and Ennwood Ave redestrian improvements								
	Rosewood Dr and Kilbourne Rd Pedestrian Improvements		1			05,06	\$94,536.00		
117 N	· · · · · · · · · · · · · · · · · · ·		1			-	\$94,536.00 age 68		

126	Two Notch Rd and Alpine Rd Pedestrian Improvements		1			03, 07	\$94,536.00		
767	Pedestrian Improvement Projects		16				\$1,512,576.00	\$580,894.	52 Aug-2019
101	Assembly St and Calhoun St Pedestrian Improvements		1			04			
102	Assembly St and Gervais St Pedestrian Improvements		1			04, 05			
103	Assembly St and Laurel St Pedestrian Improvements		1			04			
104	Assembly St and Washington St Pedestrian Improvements		1			04, 05			
105	Blossom St and Saluda Ave Pedestrian Improvements		1			05			
109	Elmwood Ave and Park St Pedestrian Improvements		1			04			
116	Main St and Calhoun St Pedestrian Improvements		1			04			
119	Rosewood Dr and Beltline Blvd Pedestrian Improvements		1			05,06			
120	Rosewood Dr and Harden St Pedestrian Improvements		1			05			
121	Rosewood Dr and Holly St Pedestrian Improvements		1			05			
123	Rosewood Dr and Marion St Pedestrian Improvements		1			05,10			
124	Rosewood Dr and Ott Rd Pedestrian Improvements		1			05			
125	Rosewood Dr and Pickens St Pedestrian Improvements		1			05, 10			
127	Two Notch Rd and Brickyard Rd Pedestrian Improvements		1			08,09			
129	Two Notch Rd and Maingate Dr/Windsor Lake Blvd Pedestria Improvements	an	1			03			
130	Two Notch Rd and Sparkleberry Ln Pedestrian Improvement	S	1			09			
	Pedestrian Improvement Total		28	0			\$2,647,008.00	\$580,894.	52
Dirt Roa	ad		Project Count	Length (miles)		District	Referendum	¹ Expended	² Substantial Completion
2014 D	irt Road Paving Package "B"	10	2.51				\$1,192,	901.01 No	ov-2014
333 E	thels Avenue		0.20		07				
	larold Street		0.26		07				
	ndia Street		0.25		07				
	Peafowl Road		0.19		07				
	Vilgrim Road		0.47		07				
	Prestley Drive Fammy Drive		0.24 0.09		07 07				
	ed Street		0.09		07				
540 1			0.17		57				

May 2020

341	Townsend Street		0.04	07		
342	William Duffie Road		0.60	07		
16	2014 Dirt Road Paving Package "C"	12	1.68		\$1,380,537.72	Jan-2015
348	Annie Entzminger Court		0.13	02		
344	Cedar Grove Lane		0.30	01		
350	Cheek Street		0.07	09		
349	Christy Creek Court		0.15	11		
351	Clayton Street		0.14	09		
345	Cliff Anderson Road		0.05	02		
352	Griggs Street		0.07	09		
353	Polk Street		0.07	09		
354	Sarah Road		0.14	09		
343	Tiger Paw Lane		0.18	01		
347	Winterwood Court		0.25	02		
346	Zachary Lane		0.13	02		
12	2014 Dirt Road Paving Package "D"	3	1.22		\$999 <i>,</i> 637.05	Jan-2015
60	Boylston Road		0.34	07		
58	Dunes Point		0.08	09		
359	Overlook Drive		0.80	07,09		
14	2014 Dirt Road Paving Package "E"	5	0.72		\$626 <i>,</i> 908.98	Jul-2015
132	Kirk Road		0.10	10		
361	Pleasant Grove Lane		0.14	10		
362	PR Webber Road		0.22	10		
363	Simon Weston Road		0.13	10		
864	Sumpter Road		0.13	10		
31	2015 Dirt Road Paving Package "F" (Jouster St.)	1	0.12		\$166,004.01	Jun-2016
'95	Jouster St		0.12	09		
58	Transportation Improvement Contract 1	15	1.66		\$2,398,494.01	Feb-2019
559	Amenity Ct Dirt Road Paving		0.07	1		
60	Archer Ave Dirt Road Paving		0.38	9		
562	Cabin Cove Rd Dirt Road Paving		0.04	1		
564	Deloach Dr Dirt Road Paving		0.07	11		
	-					
665	Hattie Rd Dirt Road Paving		0.08	7		
667	Miller Rd Dirt Road Paving		0.04	1		

669	Nassau Dr Dirt Road Paving		0.13	9			
670	Normandy Rd Dirt Road Paving		0.04	5			
671	Paul Rd Dirt Road Paving		0.1	2			
672	Pringle Rd Dirt Road Paving		0.08	11			
674	Shady Grove Church Rd Dirt Road Paving		0.08	1			
675	Tuck Ct Dirt Road Paving		0.23	9			
676	Tucker Town Ct Dirt Road Paving		0.06	10			
677	Westchester Ave Dirt Road Paving		0.21	9			
588	Dirt Road Paving Package "G"	2	0.32			\$672,041.00	pending
663	Della Mae Court		0.26	02			
849	La Brew Drive		0.06	02			
719	Dirt Road Paving Package "H"	3	0.47			\$552,757.86	pending
668	Minger Road		0.30	02			
852	W Miriam Avenue		0.02	04			
853	S Hask Jacobs Road		0.15	07			
719	Dirt Road Paving Package "I"	5	0.89			\$382,817.59	pending
699	Amick Dr		0.04	01			
704	Julian Addy Cir		0.10	01			
789	Howard Coogler Rd		0.54	01			
807	Manus Rd		0.08	01			
838	SE Sedgewood Rd		0.13	11			
771	Dirt Road Paving Package "J"	1	0.03			\$51,947.28	pending
777	Hall St		0.03	03			
	Dirt Road Total	57	9.62		\$0.00	\$8,424,046.51	L
Resurf	acing	Project Count	Length (miles)	District	Referendum	¹ Expended	² Substantial Completion
313	2014 Resurfacing Package "A"	14	4.83			\$1,379,767.10	Jun-2015
370	Brookview Lane		0.20	01			
377	Chelveston Drive		0.11	02			
368	Cheryse Court		0.16	01			
374 376	Concord Place Road Market Hall Court		0.76 0.08	01 01			
570			0.00	U1			

May 2020

366 367 365 378 371 372 373	Muskrat Run Silver Fox Lane South Royal Tower Drive Southern Drive		0.52 0.64	01		
365 378 371 372	South Royal Tower Drive		0.64			
378 371 372			0.04	01		
371 372	Southern Drive		0.27	01		
372			0.18	10		
	St. Albans Road		0.60	01		
373	St. Stephens East		0.05	01		
	St. Stephens West		0.06	01		
375	Sweet Thorne Road		1.06	01		
15	2014 Resurfacing Package "B"	16	6.10		\$1,677,016.94	Jun-2015
389	American Italian Way		0.85	10		
384	Arcola Drive		0.56	08		
392	Beaver Dam Road		0.73	09		
386	Constable Lane		0.08	08		
382	Harrington Drive		0.44	08		
381	Harvest Hill Avenue		0.07	10		
387	Hibernia Street		0.07	08		
385	Inway Drive		0.43	08		
390	Quaker Road		0.24	10		
437	Roundtree Road		0.40	07		
391	Sagemont Drive		0.46	10		
383	Splendora Drive		0.13	08		
587	Valhalla Court		0.02	09		
379	Windmill Orchard Road		0.19	09		
380	Windridge Road		0.19	09		
388	Wotan Road		1.24	09		
20	2014 Resurfacing Package "C"	15	2.36		\$1,490,665.17	Dec-2015
407	Baker House Court		0.03	07		
401	Baker House Road		0.17	07		
404	Blakesmoor Road		0.17	07		
405	Calley Court		0.03	07		
398	Claey Court		0.02	07		
397	Finn Court		0.04	07		
395	Firebridge Road		0.21	07		
396	Gale River Road		0.14	07		
394	Great North Road		0.71	07		

402	Halton Court		0.11	07	
400	King Maker Court		0.06	07	
403	South Shields Road		0.20	07	
393	Trader Mill Road		0.43	07	
406	Tweed Court		0.02	07	
586	2016 Resurfacing Package "H"	125	23.41		\$6,
470	Abberton Court		0.04	07	
471	Ashbourne Road		0.17	01	
472	Baldur Court		0.10	09	
473	Beckton Court		0.07	07	
474	Brookwood Drive		0.40	10	
475	Business Park Boulevard		0.37	07	
476	Camino Court		0.08	10	
477	Cape Lookout Court		0.08	02	
478	Chanwood Court		0.27	11	
479	Chanwood Drive		0.44	11	
480	Charles Towne Court		0.36	11	
481	Chimneyridge Drive		0.17	10	
482	Chukker Hill Court		0.02	09	
483	Cockspur Road		0.22	01	
484	Columbia Ave		0.21	02	
485	Commerce Drive NE		0.24	03	
486	Corby Court		0.03	07	
487	Cowdray Park		0.20	09	
488	Craigwood Drive		0.42	09	
489	Cranley Court		0.02	07	
490	Cranley Road		0.25	07	
491	Creekfield Court		0.06	07	
492	Crown Point Court		0.12	02	
493	Denbeck Road		0.24	01	
494	Doncaster Drive		0.56	01	
495	Durham Creek Court		0.14	07	
496	Esther Circle		0.02	07	
497	Fairfield Park Road		0.09	07	
498	Finley Road		0.21	07	
	- /			# ·	

6,650,809.28 Nov-2017

499	Flagbury Road	0.06	01
500	Fontaine Center Drive	0.30	03
501	Foxwood Knl	0.08	09
502	Freya Court	0.03	09
503	Green Rose Road	0.12	07
504	Green Springs Circle	0.04	08
505	Green Springs Court	0.18	08
585	Greengate Court	0.02	03
586	Greengate Drive	0.31	03
506	Grinders Mill Road	0.25	07
507	Gristmill Court	0.09	07
508	Halling Court	0.04	09
509	Halling Drive	0.34	09
510	Hamilton Drive	0.36	07
511	Hexham Circle	0.17	01
512	Hurlingham Drive	0.16	09
513	Kelly Court	0.04	07
514	Lansing Circle	0.26	07
515	Lee Hills Drive	0.29	11
516	Leila Lane	0.11	07
517	Lindevon Lane	0.07	07
518	Locklier Road	0.17	07
590	Loki Court	0.05	09
519	Lowescroft Circle	0.15	01
587	Maingate Drive	0.25	03
520	Midgard Court	0.02	09
521	Millhouse Circle	0.02	07
522	Millhouse Court	0.16	07
523	Millstone Court	0.09	07
524	Millwood Court	0.08	11
525	Millwood Drive	0.62	11
526	Moss Field Court	0.02	07
527	Moss Field Road	0.23	07
528	Mountain Laurel Court	0.13	08
529	Mountain Laurel Lane.	0.16	08
525		0.10	00

531	N Donar Court	0.05	09
532	N Donar Drive	0.96	09
533	N Highland Forest Drive	0.47	07
534	Newworth Court	0.08	07
591	Norse Drive	0.17	09
535	Northbrown Court	0.03	10
536	Northbrown Road	0.09	10
537	Northfield Court	0.07	07
538	Oak Brook Court	0.04	09
539	Oak Brook Drive	0.66	09
540	Oakleaf Road	0.24	08
541	Odin Court	0.05	09
542	Ola Street	0.05	07
543	Ouida Street	0.10	03
544	Paddock Place	0.03	09
545	Penelope Lane	0.12	07
546	Pioneers Point Court	0.09	02
547	Pond Ridge Road E	0.21	09
548	Ralph Court	0.07	07
549	Roxann Drive	0.05	03
550	Runneymede Court	0.03	09
551	Runneymede Drive	0.07	09
552	Saddleback Ledge Court	0.09	02
553	Saddletrail Road	0.32	07
554	Saint Albans Court	0.07	01
555	Settlers Way	0.10	02
556	Sheridan Drive	0.34	08
557	Shetford Road	0.25	01
558	Smithfield Road	0.23	03
559	Split Rock Court	0.08	02
560	Springwoods Lake Drive	0.17	07
561	Springwoods Lake Point	0.14	07
562	Stanford Ridge Court	0.07	01
563	Stockport Road	0.16	07
588	Stonegate Drive	0.36	03

564	Surfwood Drive		0.24	10	
565	Sweet Thorne Circle		0.48	01	
566	Sweet Thorne Court		0.09	01	
567	Tea Rose Court		0.06	08	
568	Thornfield Court		0.03	07	
569	Thornfield Road		0.35	07	
570	Thornridge Road		0.06	09	
571	Timber Knoll Drive		0.40	01	
572	Tomafield Court		0.04	07	
593	Valhalla Circle		0.25	09	
594	Valhalla Drive		1.66	09	
592	Valkyrie Blvd		0.27	09	
573	Valley End Court		0.03	07	
574	Wallbrook Court		0.06	01	
575	Watts Lane		0.23	07	
576	Wayland Court		0.05	09	
577	Whiteoak Ridge Road		0.17	07	
578	Wildewood Club Court		0.11	09	
579	Willow Bend Court		0.03	09	
580	Winslow Court		0.16	07	
581	Winslow Way		0.79	07	
589	Woodgate Drive		0.11	03	
582	Woodshore Circle		0.06	08	
583	Woodshore Court		0.04	08	
584	Woodshore Drive		0.41	08	
408	Pavement Management System	1		ALL	\$473,079.92 Jul-2015
597	Resurfacing Package "I"	9	1.73		\$1,016,782.77 Nov-2017
444	Brickling Road		0.46	01	
446	Cotswold Court		0.04	01	
447	Cove Court		0.07	01	
448	Cove View Drive		0.16	01	
452	Hayburg Drive		0.14	01	
453	Headwater Circle		0.27	01	
465	Shell Cracker Court		0.04	01	
468	Wells Point Drive		0.19	01	
469	Wychwood Road		0.36	01	
-				Page 76	

443	Avocet Court		0.10	02		
449	Egret Court		0.06	02		
454	Heron Court		0.01	02		
455	Heron Drive		0.62	02		
460	Merganser Court		0.05	02		
463	Peregrine Court		0.06	02		
464	Plover Court		0.07	02		
467	Swallow Court		0.07	02		
599	Resurfacing Package "K"	8	0.98		\$549,839.64	Nov-2017
450	Golden Court		0.02	07		
451	Golden Oak Circle		0.03	07		
456	Leaf Circle		0.04	07		
457	Lincolnshire Boulevard		0.12	07		
458	Lincolnshire Court		0.07	07		
459	Meadowlake Drive		0.65	07		
462	Oak Timber Circle		0.03	07		
466	Silver Oak Circle		0.02	07		
596	Resurfacing Package "M"	57	10.28		\$2,805,724.19	Nov-2018
601	Addy Court		0.05	07		
602	Aiken Hunt Circle		0.98	09		
603	Avenel Court		0.03	09		
604	Balfour Court		0.06	07		
605	Brafield Place		0.21	01, 02		
606	Brookline Court		0.03	09		
607	Bucktail Drive		0.14	01		
608	Chasewood Court		0.07	07		
609	Clay Court		0.03	01		
610	Clearidge Court		0.03	07		
611	Clearwell Court		0.04	07		
612	Darcy Court		0.03	02		
613	Den Hague Court		0.05	09		
614	Deuce Court		0.06	01		
615	Doral Court		0.03	09		
616	Elton Court		0.04	07		
617	Fawnwood Court		0.07	07		

618 Firestone Court 0.03 09 619 Forty Love Point 0.55 01 620 Glen Ridge Court 0.10 01 621 Gleneagle Circle (NE section) 0.63 01 622 Glenhawk Loop 0.26 01 623 Green Rose Road 0.81 07 624 Kenmure Court 0.03 09 625 Lancer Court 0.02 07 626 Lionburg Court 0.02 07 627 Marway Court 0.02 01 638 Match Point Drive 0.31 01 630 Misty Glen Court 0.11 01 631 Newcourt Place 0.04 07 632 North Crossing Court 0.19 01 633 North Crossing Drive 0.15 09 634 Persimmon Wood Court 0.19 01 635 Pintail Lane 0.10 01 636 Pond Edge Lane 0.20 07 640 Sagamare Road 0.20 07<
620 Glen Ridge Court 0.10 01 621 Glenagle Circle (NE section) 0.63 01 622 Glenhawk Loop 0.26 01 623 Green Rose Road 0.81 07 624 Kenmure Court 0.03 09 625 Lancer Court 0.07 07 626 Lionburg Court 0.02 01 627 Marway Court 0.02 01 628 Match Point Drive 0.31 01 629 Meadow Creek Drive 0.17 07 630 Mity Glen Court 0.04 07 631 North Crossing Court 0.06 09 632 North Crossing Drive 0.15 09 633 North Crossing Drive 0.10 01 635 Pintail Lane 0.10 01 637 Racket Road 0.29 01 638 Riverwalk Way 0.26 01, 02 639 Ruthberry Court
621 Gleneagle Circle (NE section) 0.63 01 622 Glenhawk Loop 0.26 01 623 Green Rose Road 0.81 07 624 Kenmure Court 0.03 09 625 Lancer Court 0.07 07 626 Lionburg Court 0.02 01 627 Marway Court 0.02 01 628 Match Point Drive 0.31 01 629 Meadow Creek Drive 0.17 07 630 Misty Glen Court 0.11 01 631 Newcourt Place 0.06 09 633 North Crossing Court 0.19 01 634 Persimmon Wood Court 0.19 01 635 Pintail Lane 0.10 01 636 Pond Edge Lane 0.00 01 638 Riverwalk Way 0.26 01,02 07 639 Ruthberry Court 0.03 09 04 643 Saygrass Court 0.03 09 644 Staffwood Drive
621 Gleneagle Circle (NE section) 0.63 01 622 Glenhawk Loop 0.26 01 623 Green Rose Road 0.81 07 624 Kenmure Court 0.07 07 625 Lancer Court 0.02 07 626 Lionburg Court 0.02 07 627 Marway Court 0.02 01 628 Match Point Drive 0.31 01 629 Meadow Creek Drive 0.17 07 630 Misty Glen Court 0.11 01 631 Newcourt Place 0.06 09 633 North Crossing Court 0.19 01 634 Persimmon Wood Court 0.19 01 635 Pintail Lane 0.10 01 636 Pond Edge Lane 0.07 07 638 Riverwalk Way 0.26 01,02 07 639 Ruthberry Court 0.07 07 07 640 Sagamare Road 0.20 07 07 641 Saw
622 Glenhawk Loop 0.26 01 623 Green Rose Road 0.81 07 624 Kenmure Court 0.03 09 625 Lancer Court 0.07 07 626 Lionburg Court 0.02 01 627 Marway Court 0.02 01 628 Match Point Drive 0.31 01 629 Meadow Creek Drive 0.11 01 630 Misty Glen Court 0.04 07 631 Newcourt Place 0.04 07 632 North Crossing Court 0.15 09 633 North Crossing Drive 0.19 01 634 Persimmon Wood Court 0.19 01 635 Pintail Lane 0.10 01 636 Pond Edge Lane 0.07 07 638 Riverwalk Way 0.26 01,02 639 Ruthberry Court 0.07 07 641 Saugrass Court 0.08 09 642 Set Point Court 0.04 01 </td
623 Green Rose Road 0.81 07 624 Kennure Court 0.03 09 625 Lancer Court 0.07 07 626 Lionburg Court 0.02 01 627 Marway Court 0.02 01 628 Match Point Drive 0.31 01 629 Meadow Creek Drive 0.17 07 630 Misty Glen Court 0.11 01 631 Newcourt Place 0.04 07 632 North Crossing Court 0.06 09 633 North Crossing Court 0.19 01 634 Persimmon Wood Court 0.19 01 635 Pintail Lane 0.10 01 636 Pond Edge Lane 0.10 01 637 Racket Road 0.20 07 648 Riverwalk Way 0.26 01,02 639 Ruthberry Court 0.03 09 642 Set Point Court 0.04 01 643 Spglass Court 0.08 09
624 Kenmure Court 0.03 09 625 Lancer Court 0.07 07 626 Lionburg Court 0.02 07 627 Marway Court 0.02 01 628 Match Point Drive 0.31 01 629 Meadow Creek Drive 0.17 07 630 Misty Glen Court 0.11 01 631 Newcourt Place 0.04 07 632 North Crossing Court 0.15 09 633 North Crossing Drive 0.15 09 634 Persimmon Wood Court 0.19 01 635 Pintail Lane 0.11 09 636 Pond Edge Lane 0.10 01 637 Racket Road 0.29 01 638 Riverwalk Way 0.26 01,02 639 Sagamare Road 0.20 07 640 Sagamare Road 0.20 07 641 Sawgrass Court 0.08 09 642 Set Point Court 0.04 01
625 Lancer Court 0.07 07 626 Lionburg Court 0.02 07 627 Marway Court 0.02 01 628 Match Point Drive 0.31 011 629 Meadow Creek Drive 0.17 07 630 Misty Glen Court 0.11 011 631 Newcourt Place 0.04 07 632 North Crossing Court 0.06 09 633 North Crossing Drive 0.15 09 634 Persimmon Wood Court 0.19 01 635 Pintail Lane 0.10 01 636 Pond Edge Lane 0.07 07 637 Racket Road 0.29 01 638 Riverwalk Way 0.26 01,02 639 Ruthberry Court 0.07 07 640 Sagamare Road 0.20 07 641 Sawgrass Court 0.03 09 642 Set Point Court 0.4 01 643 Spyglass Court 0.54 01
626 Lionburg Court 0.02 07 627 Marway Court 0.02 01 628 Match Point Drive 0.31 01 629 Meadow Creek Drive 0.17 07 630 Misty Glen Court 0.11 01 631 Newcourt Place 0.04 07 632 North Crossing Court 0.06 09 633 North Crossing Court 0.19 01 634 Persimmon Wood Court 0.19 01 635 Pintail Lane 0.10 01 636 Pond Edge Lane 0.10 01 637 Racket Road 0.29 01 638 Riverwalk Way 0.26 01,02 639 Ruthberry Court 0.07 07 640 Sagamare Road 0.20 07 641 Sawgrass Court 0.08 09 642 Set Point Court 0.04 01 643 Spyglass Court 0.08 09 644 Staffwood Drive 0.54 01 </td
627 Marway Court 0.02 01 628 Match Point Drive 0.31 01 629 Meadow Creek Drive 0.17 07 630 Misty Glen Court 0.11 01 631 Newcourt Place 0.04 07 632 North Crossing Court 0.06 09 633 North Crossing Drive 0.15 09 634 Persimmon Wood Court 0.19 01 635 Pintail Lane 0.11 09 636 Pond Edge Lane 0.10 01 637 Racket Road 0.29 01 638 Riverwalk Way 0.26 01, 02 639 Ruthberry Court 0.07 07 640 Sagamare Road 0.20 07 641 Sawgrass Court 0.03 09 642 Set Point Court 0.04 01 643 Spyglass Court 0.08 09 644 Staffwood Drive 0.54 01 645 Stamhope Court 0.10 07 <
628 Match Point Drive 0.31 01 629 Meadow Creek Drive 0.17 07 630 Misty Glen Court 0.11 01 631 Newcourt Place 0.04 07 632 North Crossing Court 0.06 09 633 North Crossing Drive 0.15 09 634 Persimmon Wood Court 0.19 01 635 Pintail Lane 0.10 01 636 Pond Edge Lane 0.10 01 637 Racket Road 0.29 01 638 Riverwalk Way 0.26 01,02 639 Ruthberry Court 0.07 07 640 Sagamare Road 0.20 07 641 Sawgrass Court 0.03 09 642 Set Point Court 0.04 01 643 Spyglass Court 0.08 09 644 Staffwood Drive 0.54 01 645 Stamhope Court 0.14 07 645 Stamhope Court 0.06 01
629 Meadow Creek Drive 0.17 07 630 Misty Glen Court 0.11 01 631 Newcourt Place 0.04 07 632 North Crossing Court 0.06 09 633 North Crossing Drive 0.15 09 634 Persimmon Wood Court 0.19 01 635 Pintail Lane 0.10 01 636 Pond Edge Lane 0.10 01 637 Racket Road 0.29 01 638 Riverwalk Way 0.26 01, 02 639 Ruthberry Court 0.07 07 640 Sagamare Road 0.20 07 641 Sawgrass Court 0.03 09 642 Set Point Court 0.04 01 643 Spyglass Court 0.08 09 644 Staffwood Drive 0.54 01 645 Stamhope Court 0.07 01 645 Stamhope Court 0.07 01 645 Tiellbury Drive 0.00 0.07
631 Newcourt Place 0.04 07 632 North Crossing Court 0.06 09 633 North Crossing Drive 0.15 09 634 Persimmon Wood Court 0.19 01 635 Pintail Lane 0.11 09 636 Pond Edge Lane 0.10 01 637 Racket Road 0.29 01 638 Riverwalk Way 0.26 01,02 639 Ruthberry Court 0.07 07 640 Sagamare Road 0.20 07 641 Sawgrass Court 0.03 09 642 Set Point Court 0.04 01 643 Spyglass Court 0.08 09 644 Staffwood Drive 0.54 01 645 Stamhope Court 0.07 01 645 Stamhope Court 0.07 01 645 Teal Way 0.08 09 647 Tennis Court 0.07 01 648 Tillbury Drive 0.006 01
631 Newcourt Place 0.04 07 632 North Crossing Court 0.06 09 633 North Crossing Drive 0.15 09 634 Persimmon Wood Court 0.19 01 635 Pintail Lane 0.11 09 636 Pond Edge Lane 0.10 01 637 Racket Road 0.29 01 638 Riverwalk Way 0.26 01,02 639 Ruthberry Court 0.07 07 640 Sagamare Road 0.20 07 641 Sawgrass Court 0.03 09 642 Set Point Court 0.04 01 643 Spyglass Court 0.08 09 644 Staffwood Drive 0.54 01 645 Stamhope Court 0.07 01 645 Stamhope Court 0.07 01 645 Teal Way 0.00 007 646 Teil Way 0.06 01 647 Tennis Court 0.06 01 <
633 North Crossing Drive 0.15 09 634 Persimmon Wood Court 0.19 01 635 Pintail Lane 0.11 09 636 Pond Edge Lane 0.10 01 637 Racket Road 0.29 01 638 Riverwalk Way 0.26 01, 02 639 Ruthberry Court 0.07 07 640 Sagamare Road 0.20 07 641 Sawgrass Court 0.03 09 642 Set Point Court 0.04 01 643 Spyglass Court 0.08 09 644 Staffwood Drive 0.54 01 645 Stamhope Court 0.14 07 646 Teal Way 0.08 09 647 Tennis Court 0.07 01 648 Tillbury Drive 0.10 07 649 Tipton Circle 0.06 01 650 Toms Chase Road 0.12 09
633 North Crossing Drive 0.15 09 634 Persimmon Wood Court 0.19 01 635 Pintail Lane 0.11 09 636 Pond Edge Lane 0.10 01 637 Racket Road 0.29 01 638 Riverwalk Way 0.26 01,02 639 Ruthberry Court 0.07 07 640 Sagamare Road 0.20 07 641 Sawgrass Court 0.03 09 642 Set Point Court 0.04 01 643 Spyglass Court 0.08 09 644 Staffwood Drive 0.54 01 645 Stamhope Court 0.14 07 646 Teal Way 0.08 09 647 Tennis Court 0.07 01 648 Tillbury Drive 0.10 07 649 Tipton Circle 0.06 01 650 Toms Chase Road 0.12 09
635 Pintail Lane 0.11 09 636 Pond Edge Lane 0.10 01 637 Racket Road 0.29 01 638 Riverwalk Way 0.26 01, 02 639 Ruthberry Court 0.07 07 640 Sagamare Road 0.20 07 641 Sawgrass Court 0.03 09 642 Set Point Court 0.04 01 643 Spyglass Court 0.08 09 644 Staffwood Drive 0.14 07 645 Stamhope Court 0.07 01 646 Teal Way 0.08 09 647 Tennis Court 0.07 01 648 Tillbury Drive 0.10 07 649 Tipton Circle 0.06 01 650 Toms Chase Road 0.12 09
636Pond Edge Lane0.1001637Racket Road0.2901638Riverwalk Way0.2601, 02639Ruthberry Court0.0707640Sagamare Road0.2007641Sawgrass Court0.0309642Set Point Court0.0401643Spyglass Court0.0809644Staffwood Drive0.5401645Stamhope Court0.0701646Teal Way0.0809647Tennis Court0.0701648Tillbury Drive0.1007649Tipton Circle0.0601650Toms Chase Road0.1209
637 Racket Road 0.29 01 638 Riverwalk Way 0.26 01, 02 639 Ruthberry Court 0.07 07 640 Sagamare Road 0.20 07 641 Sawgrass Court 0.03 09 642 Set Point Court 0.04 01 643 Spyglass Court 0.08 09 644 Staffwood Drive 0.54 01 645 Stamhope Court 0.14 07 646 Teal Way 0.08 09 647 Tennis Court 0.07 01 648 Tillbury Drive 0.10 07 649 Tipton Circle 0.06 01 650 Toms Chase Road 0.12 09
638Riverwalk Way0.2601, 02639Ruthberry Court0.0707640Sagamare Road0.2007641Sawgrass Court0.0309642Set Point Court0.0401643Spyglass Court0.0809644Staffwood Drive0.5401645Stamhope Court0.1407646Teal Way0.0809647Tennis Court0.0701648Tillbury Drive0.1007649Tipton Circle0.0601650Toms Chase Road0.1209
639Ruthberry Court0.0707640Sagamare Road0.2007641Sawgrass Court0.0309642Set Point Court0.0401643Spyglass Court0.0809644Staffwood Drive0.5401645Stamhope Court0.1407646Teal Way0.0809647Tennis Court0.0701648Tillbury Drive0.1007649Tipton Circle0.0601650Toms Chase Road0.1209
639Ruthberry Court0.0707640Sagamare Road0.2007641Sawgrass Court0.0309642Set Point Court0.0401643Spyglass Court0.0809644Staffwood Drive0.5401645Stamhope Court0.1407646Teal Way0.0809647Tennis Court0.0701648Tillbury Drive0.1007649Tipton Circle0.0601650Toms Chase Road0.1209
641 Sawgrass Court 0.03 09 642 Set Point Court 0.04 01 643 Spyglass Court 0.08 09 644 Staffwood Drive 0.54 01 645 Stamhope Court 0.14 07 646 Teal Way 0.08 09 647 Tennis Court 0.07 01 648 Tillbury Drive 0.10 07 649 Tipton Circle 0.06 01 650 Toms Chase Road 0.12 09
642 Set Point Court 0.04 01 643 Spyglass Court 0.08 09 644 Staffwood Drive 0.54 01 645 Stamhope Court 0.14 07 646 Teal Way 0.08 09 647 Tennis Court 0.07 01 648 Tillbury Drive 0.10 07 649 Tipton Circle 0.06 01 650 Toms Chase Road 0.12 09
643Spyglass Court0.0809644Staffwood Drive0.5401645Stamhope Court0.1407646Teal Way0.0809647Tennis Court0.0701648Tillbury Drive0.1007649Tipton Circle0.0601650Toms Chase Road0.1209
644 Staffwood Drive 0.54 01 645 Stamhope Court 0.14 07 646 Teal Way 0.08 09 647 Tennis Court 0.07 01 648 Tillbury Drive 0.10 07 649 Tipton Circle 0.06 01 650 Toms Chase Road 0.12 09
645 Stamhope Court 0.14 07 646 Teal Way 0.08 09 647 Tennis Court 0.07 01 648 Tillbury Drive 0.10 07 649 Tipton Circle 0.06 01 650 Toms Chase Road 0.12 09
646Teal Way0.0809647Tennis Court0.0701648Tillbury Drive0.1007649Tipton Circle0.0601650Toms Chase Road0.1209
647 Tennis Court 0.07 01 648 Tillbury Drive 0.10 07 649 Tipton Circle 0.06 01 650 Toms Chase Road 0.12 09
648 Tillbury Drive 0.10 07 649 Tipton Circle 0.06 01 650 Toms Chase Road 0.12 09
649 Tipton Circle 0.06 01 650 Toms Chase Road 0.12 09
650 Toms Chase Road 0.12 09
651 Torwood Drive 1.02 07
652Touchfield Court0.0807
653 Ultra Way 0.11 01
Page 78

655	Windward Court		0.03	07		
656	Woodlands Ridge Road		0.37	09		
657	Yorkton Court		0.08	07		
764	Resurfacing Package "O"	39	4.57		\$1,264,981.11	Nov-2019
822	Baying Hound Way		0.09	09		
823	Berry Ridge Court		0.05	08		
839	Brook Hollow Drive		0.40	08		
824	Carty Drive		0.22	07		
825	Charring Drive		0.06	07		
826	Coland Court		0.09	07		
827	Fair Oaks Drive		0.05	07		
828	Fenwick Court		0.06	08		
829	Firebrick Lane		0.10	10		
830	Fonthill Court		0.06	09		
831	Gateway Corporate Blvd		0.10	07		
832	Gyle Court		0.08	07		
833	Harwell Drive		0.29	09		
834	Joye Circle		0.04	08		
835	Larry Court		0.05	07		
836	Loblolly Drive		0.05	07		
837	Lost Trees Court		0.04	08		
838	Maple Ridge Road		0.45	07		
840	Muirfield Court West		0.18	09		
841	Oak Forest Circle		0.08	07		
842	Pembury Court		0.03	07		
843	Portchester Court		0.03	07		
844	Radcot Court		0.06	08		
845	Salusbury Lane		0.34	08		
846	Sly Fox Run		0.08	09		
847	Springtree Road		0.11	07		
848	Sprucewood Lane		0.03	07		
849	Staffort Court		0.03	10		
850	Summer Vale Drive		0.24	07		
851	Surrey Lane		0.06	08		
852	Sutter Mills Court		0.06	10		

853	Twin Eagles Drive		0.32	07			
854	Ventura Court		0.13	08			
855	Ward Court		0.03	03			
856	Wheatridge Court		0.09	08			
857	Whiteoak Ridge Lane		0.04	07			
858	Whitfield Court		0.17	07			
859	Winding Creek Lane		0.11	08			
860	Woodlands Ridge Lane		0.07	09			
658	Transportation Improvement Contract 1	21	6.73			\$2,838,162.46	Feb-2019
678	Arborgate Circle Resurfacing		0.36	02			
679	Beatty Downs Road Resurfacing		0.13	02			
680	Bentwood Court Resurfacing		0.06	09			
681	Calico Circle Resurfacing		0.31	02			
682	Calico Lane Resurfacing		0.74	02			
445	Cedar Lake Road Resurfacing		0.19	07			
684	Frontier Road Resurfacing		0.32	02			
685	Gatlin Court Resurfacing		0.04	11			
686	Gatlin Drive Resurfacing		0.44	11			
687	Harwood Drive Resurfacing		0.20	11			
688	Hickory Ridge Drive Resurfacing		0.59	10			
689	Irish Court Resurfacing		0.04	07			
461	Montreat Court Resurfacing		0.06	11			
690	Old Well Road Resurfacing		0.91	01			
691	Padgett Road Resurfacing		0.23	11			
692	Parkingson Drive Resurfacing		0.18	03			
693	Powers Court Resurfacing		0.06	11			
694	Sherry Court Resurfacing		0.04	03			
695	Stoopwood Court Resurfacing		0.03	02			
696	Summit Parkway Resurfacing		1.24	08			
697	W Ashford Way Resurfacing		0.56	01			
765	Resurfacing Package "P"	1	0.12			\$721,482.97	
698	W Ashford Court		0.12	01			
	Resurfacing Total	314	62.15		\$0.00	\$21,413,299.94	
	Completed Projects	452	89.51		5141,527,214.7	9 \$110,602,020.92	
	ded" amounts are expenditures to date and may not indicate final						
² The col	ntractor may continue to finalize minor project details beyond the	date of substantial completion	1.				

Page 80

RIGHT-OF-WAY ACQUISITION SUMMARY

Project		Total Tracts	Offers Made	Tracts Acquired	Condem- nations	Relocations	% Complete
Widening	r						
271	Atlas Rd Widening	147	110	147	30	0	99%
425	Bluff Rd Widening Phase 1	12	9	8	4	0	100%
273 276	Blythewood Rd Widening (Syrup Mill Road to I-77) Clemson Rd Widening	22 27	22 25	15 25	7 2	0 0	95% 100%
276	North Main Street Widening	97	69	25 76	20	1	100%
283	Shop Rd Widening (<i>R/W stopped per County Direction</i>)	39	39	5	0	0	13%
Intersection				C C	·	Ū.	
293	Bull Street and Elmwood Avenue Intersection	8	3	7	0	0	88%
297	Garners Ferry Road and Harmon Road Intersection	4	4	4	0	0	100%
301	N. Springs Road and Harrington Road Intersection	11	5	11	0	0	100%
303	Screaming Eagle Road and Percival Road Intersection	6	2	6	0	0	100%
295	Clemson Road/Sparkleberry Lane Intersection (early acquisition)	1	1	1	0	0	100%
292	Broad River Rd. and Rushmore Rd. Intersection	2	2	2	0	0	100%
296	Farrow Rd. and Pisgah Church Rd. Intersection	3	3	2	1	0	100%
299	Kennerly Rd. and Coogler Rd./Steeple Ridge Rd. Intersection	7	7	4	3	0	100%
302	North Springs Rd. and Risdon Way Intersection	8					
304	Summit Pkwy and Summit Ridge Dr Intersection						
294	Clemson Rd. and Rhame Rd./North Springs Rd. Intersection	18			5		100%
Special 290	Shop Road Extension Phase 1	10	8	9	1	0	100%
Innovista							
321	Innovista Transportation Related Projects 2 - Greene Street Phase 2	20	8	20	0	1	90%
Neighbor	hood Improvement						
325	Broad River Neighborhood Improvements	1	0	1	0	0	100%
Page 81 Greenwa	v						
144	Three Rivers Greenway Extension Ph. 1	1	1	1	0	0	100%

IVIAV 2020

326	Decker Blvd/Woodfield Park Neighborhood Improvements	5	0	5	0	0	100%
318	Southeast Richland Neighborhood Improvements	19	18	19	1	0	100%
Sidewall							
178	Percival Road Sidewalk (Forest Drive to Northshore Road)	3	0	0	0	0	0%
164	Harrison Road Sidewalk (Two Notch Road to Forest Drive)	20	14	20	0	0	100%
180	Polo Rd Sidewalk (Mallet Hill Road to Alpine Road)	7	7	7	0	0	100%
595	Clemson Road Sidewalk (Frontage Road to Percival Road)	1	0	1	0	0	100%
595	Two Notch Road Sidewalk (Lionsgate to Pine Springs)	5	0	5	0	0	100%
167	Koon Road Sidewalk (Malinda Road to Farmview Street)	2	0	2	0	0	100%
412	Alpine Road Sidewalk (Two Notch Rd to Percival Rd)	5	4	5	0	0	100%
160	Franklin Street Sidewalk						
187	Sunset Drive Sidewalk (Elmhurst Road to River Drive)	17	3	16	0	0	94%
183	School House Road Sidewalk	1	1	1	0	0	100%
	Total	524	362	426	73	2	

UTILITY SUMMARY (active projects)

				m/Letter Sta		Relocat	ion Status		Baseline Co	st Estimate			Forecast/A	Actual Cost		
Name	Prior Rights	*Form Type	To Utility	Final Form Utility	Form to County	Start	Complete	DOT	County	Utility	Total	DOT	County	Utility	Total	Variance
146 - Alpine Rd Sidewalk (Two I	lotch Rd to Per	cival Rd)														
% CE Place Holder									240,929		240,929					-240,92
AT&T-D																,=
Charter/ TWC/ Spectrum																
City of Columbia - Water																
East Richland County Public Servce District (ERCPSD)	No	NCL														
SCE&G - Distribution																
SCE&G Gas																
Spirit Communications																
· ·									240,929		240,929					-240,92
271 - Atlas Rd Widening																
AT&T-D	Yes	UAF			10/24/16				100.000		100,000					-100,00
AT&T-D	No	NCL			-, , -					1.000.000	1,000,000					-1,000,00
AT&T-T	No	NCL								, ,	,,					,,.
CenturyLink	No	NCL														
Charter/ TWC/ Spectrum	No	NCL														
City of Columbia - Sewer									172,500	172,500	345,000					-345,00
City of Columbia - Water	Yes	UAF							2,657,938		5,315,876					-5,315,87
Level 3/ CenturyLink																
MCI	No	NCF														
SCDOT - Traffic Signal	No	NCL														
SCE&G - Distribution	Yes	UAF							2,769,293		2,769,293					-2,769,29
SCE&G - Transmission	Yes	NCF														
SCE&G Gas	No	NCL														
Spirit Communications	No	NCL														
TWC/Spectrum (Now Charter)	No	NCL														
									5,699,731	3,830,438	9,530,169					-9,530,16
272 - Bluff Road Phase 2 Improv	ements															
AT&T-D	No	NCL														
AT&T-D	No	UAF														
Charter/ TWC/ Spectrum	No	UAF														
City of Columbia - Sewer	No	NCL							382,950	382.950	765,900					-765,90
City of Columbia - Water	Yes	UAF									2,586,293					-2,586,29
East Richland County Public Servce District (ERCPSD)	No	UAF								_,,_						
Level 3/ CenturyLink	No	NCL														
SCDOT - Fiber	Yes	UAF														
SCDOT - Traffic Signal	Yes	UAF														
SCE&G - Distribution	No	UAF							1,200,000	300,000	1,500,000					-1,500,00
SCE&G - Transmission	No	UAF							,, , ,		,,					,,

				m/Letter Sta	atus	Relocat	tion Status		Baseline Co	st Estimate	: l		Forecast/A	Actual Cost		
Name	Prior Rights	*Form Type	To Utility	Final Form Utility	Form to County	Start	Complete	DOT	County	Utility	Total	DOT	County	Utility	Total	Variance
SCE&G Gas	No	NCL														
Spirit Communications	No	NCL														
University of South Carolina	No	UAF														
,									2.876.096	1.976.096	4,852,193					-4,852,19
		1							,- ,	//						,,-
273 - Blythewood Rd Widening (Syrup Mill Roa	ad to I-77)														
% CE Place Holder	<u> </u>															
AT&T-D	No	UAF														
Fairfield Electric Cooperative -	No	UAF							350,000		350,000					-350,00
Blythewood	NO	UAI							550,000		330,000					-550,00
Fairfield/Truvista	No	UAF							75,000		75,000					-75,00
Communications	INO	UAF							75,000		75,000					-75,00
	NL	1145														
NI America (Palmetto Utilities)	No	UAF														
Richland School District Two	No	NCL														
SCE&G Gas	No	UAF														
Town of Winnsboro	No	UAF							75,000		75,000					-75,00
TWC/Spectrum (Now Charter)	No	UAF														
									500,000		500,000					-500,00
325 - Broad River Neighborhood	Improvement	s	-													-
% CE Place Holder									5,000		5,000					-5,00
AT&T-D																
Charter/ TWC/ Spectrum																
City of Columbia - Sewer																
City of Columbia - Water																
SCE&G - Distribution	No	NCL	07/01/16							5,000	5,000					-5,00
SCE&G Gas	No	UAF	07/01/16							-,	-,					
SCE&G Gas High Pressure		0/11	01/01/20													
Secure dus high ressure									5,000	5,000	10,000					-10,00
									5,000	5,000	10,000					-10,00
275 - Broad River Rd Widening																
AT&T-D	Yes	UAF														
									1 6 20 200	1 620 200	2 240 600					2 240 00
City of Columbia - Water	Yes	UAF							1,620,300	1,620,300	3,240,600					-3,240,60
Level 3/ CenturyLink	No	NCL					_									
Mid-Carolina Electric	Yes	UAF							1,347,500	1,347,500	2,695,000					-2,695,00
Cooperative																
PBT Telecom (Comporium)	No	NCL														
		UAF							808,500	808,500	1,617,000					-1,617,00
Richland County Utilities - Sewer		NCL														
Richland County Utilities - Sewer SCE&G - Distribution	No	NCL														
	No No	UAF							123,750	1,113,750	1,237,500					-1,237,50
SCE&G - Distribution									123,750	1,113,750	1,237,500					-1,237,50
SCE&G - Distribution SCE&G Gas	No	UAF							123,750 577,500		1,237,500 577,500					-1,237,50

293 - Bull St. and Elmwood Ave. Intersection

			Forr	n/Letter Sta	atus	Relocati	on Status		Baseline Cos	st Estimate	2		Forecast//	Actual Cost		
Name	Prior Rights	*Form Type	To Utility	Final Form Utility	Form to County	Start	Complete	DOT	County	Utility	Total	DOT	County	Utility	Total	Variance
AT&T-D				otility	county											
Charter/ TWC/ Spectrum																
City of Columbia - Sewer																
City of Columbia - Traffic Signal																
City of Columbia - Water																
SC State Government																
SCE&G - Distribution									350,000		350,000					-350,00
SCE&G Gas																
Spirit Communications	No	NCL														
									350,000		350,000					-350,00
327 - Candlewood Neighborhood	Improvemen	**														
% CE Place Holder	improvemen								7,630		7,630					-7,63
AT&T-D	No	NCL														/
Charter/ TWC/ Spectrum	No	NCL														
City of Columbia - Water	No	NCF														
Ni America (Palmetto of	No	UAF														
Richland County)		07.1														
SCE&G - Distribution	No	UAF														
SCE&G Gas	No	UAF														
		0/11							7,630		7,630					-7,63
276 - Clemson Rd Widening	1															,
AT&T-D	No	NCL				10/15/17	02/01/18									
Charter/TWC/Spectrum	No	NCL			12/02/16	03/01/18	04/01/18									
City of Columbia - Traffic Signal	No	UAF														
City of Columbia - Water	Yes	UAF				09/02/17	02/28/18		1,393,800		1,393,800					-1,393,80
NI America (Palmetto Utilities)	Yes	UAF					11/15/17		360,291		360,291					-360,29
Richland School District Two	No	NCL		03/28/17			07/01/17									
SCE&G - Distribution	Yes	UAF					02/01/18		239,066		239,066					-239,06
SCE&G Gas	No	NCL					06/15/17									
Spirit Communications	No	NCL					03/01/18									
									1,993,157		1,993,157					-1,993,15
295 - Clemson Rd. and Sparklebe	rry Ln. (to Mal	llet Hill Rd.) In	tersection			1										
% CE Place Holder																
AT&T-D	No	NCL														
City of Columbia - Water	No	NCL							345,000		345,000					-345,00
East Richland County Public	No	NCL														
Servce District (ERCPSD)																
SCDOT - Fiber	No	NCL														
SCE&G - Distribution	No	NCL														
SCE&G - Transmission	No	UAF							150,000		150,000					-150,00
SCE&G Gas	No	NCL														
TWC/Spectrum (Now Charter)	No	NCL														

			Forr	n/Letter St		Relocat	ion Status		Baseline Co	st Estimate	5		Forecast//	Actual Cost		
Name	Prior Rights	*Form Type	To Utility	Final Form Utility	Form to County	Start	Complete	DOT	County	Utility	Total	DOT	County	Utility	Total	Variance
									495,000		495,000					-495,000
326 - Decker Blvd/Woodfield Par	rk Neighborho	od Improvem	ents						1 105 061		4 405 064					4 405 004
% CE Place Holder									1,105,061		1,105,061					-1,105,061
AT&T-D Charter/ TWC/ Spectrum																
City of Columbia - Sewer																
City of Columbia - Water																
East Richland County Public																
Servce District (ERCPSD)																
Richland School District Two SCDOT - Traffic Signal							-									
SCE&G - Distribution																
SCE&G Gas																
SCEQUIDAS									1,105,061		1,105,061					-1,105,061
									1,100,001		1)200)001					
747 - Dirt Road Paving Package "	'I''															
% CE Place Holder																
AT&T-D																
Charter/ TWC/ Spectrum																
East Richland County Public Servce District (ERCPSD)																
Level 3/ CenturyLink																
MCI																
Mid-Carolina Electric Cooperative																
Richland County Utilities - Sewer	-															
SCE&G - Distribution																
SCE&G Gas																
297 - Garners Ferry Rd. and Harn	non Rd. Inters	ection			1											
% CE Place Holder																
% CE Place Holder									42,950		42,950					-42,950
AT&T-D																
CenturyLink																
Charter/ TWC/ Spectrum																
City of Columbia - Sewer																
City of Columbia - Water																
Level 3/ CenturyLink		NCF														
SCE&G - Distribution		UAF											11,629		11,629	11,629
SCE&G Gas																
Spirit Communications																
									42,950		42,950		11,629		11,629	-31,321

Name	Prior Kignts	*Form Type	For To Litility	m/Letter Sta Final Form	atus Form το County		on Status Complete	DOT	Baseline Co County	st Estimate Utility	Total	Forecast// DOT	Actual Cost County	Utility	Total	variar
			rootinty	Otility	county											
164 - Harrison Road Sidewalk (Tv	wo Notch Rd. t	o Forest Dr.)														
% CE Place Holder									107,935		107,935					-10
AT&T-D		NCL														
AT&T-D	No	UAF														
Charter/ TWC/ Spectrum	No	NCL	_	02/14/18												
City of Columbia - Sewer	No	NCL		- , , -												
City of Columbia - Water	No	NCL														
SCE&G - Distribution	Yes	UAF											155,210		155,210	15
SCE&G Gas	No	NCL											100,210		100,210	10
	NO	NCL							107,935		107,935		155,210		155,210	4
				-		- -										
321 - Innovista Transportation Re AT&T-D	elated Projects No	S 2 - Greene S UAF	treet Phase	2					40,000		40,000					-4
Charter/TWC/ Spectrum	No	NCL							40,000		40,000					-4
· · · ·		UAF							,							-4
City of Columbia - Traffic Signal	Yes								350,000		350,000					
City of Columbia - Water	No	UAF							150,000		150,000					-15
Level 3/ CenturyLink	No	NCL							40,000		40,000					-4
MCI	Yes	NCF														
SCE&G - Distribution	No	UAF							700,000		700,000		811,327		811,327	11
SCE&G Gas	No	NCL														
Spirit Communications	No	NCL							40,000		40,000					-4(
Street Lighting	Yes	UAF							150,000		150,000					-15
University of South Carolina	No	UAF							60,000		60,000					-6
									1,570,000		1,570,000		811,327		811,327	-75
279 - Lower Richland Blvd Wider	ning															
% CE Place Holder									300,000		300,000					-30
City of Columbia - Water	No	NCL														
SCE&G - Distribution	No	NCL														
									300,000		300,000					-30
280 - North Main Street Widenin	σ															
AT&T-D	No	NCL		01/25/16		03/20/17	08/15/17									
City of Columbia - Traffic Signal	No	NCL		, _0, _0			11/30/18		3,151,061		3,151,061					-3,15
City of Columbia - Water	No	NCL					04/25/19		5,151,001	5,784,706	5,784,706					-5,78
DukeNet (Time Warner Cable)	No	NCL					06/01/17			5,704,700	5,764,700					-3,70
Level 3/ CenturyLink	No	NCL					11/30/18		1,050,354		1,050,354					-1,05
SCE&G - Distribution	NO	NCL				06/01/17			8,268,929		8,268,929					-1,05
						01/01/10	00/13/1/		0,200,929		0,200,929					-ō,2t
SCE&G - Transmission	Yes	NCF		02/11/165		05/45/67	00/45/47									
SCE&G Gas	No	NCL		02/11/16			08/15/17									
Street Lighting	No	UAF					09/18/19		3,137,003		3,137,003					-3,1
TWC/Spectrum (Now Charter)	No	NCL				06/15/17	11/30/18		1,050,354		1,050,354					-1,0
									16,657,701	5,784,70622,442	2,407				-22,442,407	

				m/Letter Sta	atus	Relocat	ion Status		Baseline Co	st Estimate	2		Forecast/A	Actual Cost		
Name	Prior Rights	*Form Type	To Utility	Final Form Utility	Form to County	Start	Complete	DOT	County	Utility	Total	DOT	County	Utility	Total	Variance
301 - North Springs Rd. and Harr	ington Rd Int	ersection														
% CE Place Holder	ington Ru. int	ersection							48,920		48,920					-48,92
AT&T-D									40,520		40,520					+0,57
Charter/ TWC/ Spectrum																
City of Columbia - Water																
NI America (Palmetto Utilities)																
Richland School District Two		NCF														
SCE&G - Distribution																
SCE&G Gas																
Seede Gus									48,920		48,920					-48,92
178 - Percival Road Sidewalk (For	rest Dr to Nor	thshore Rd, p	reviously D	ecker Blvd)			1		222.000		220 625					000 51
% CE Place Holder	•								220,680		220,680					-220,68
AT&T-D	No	UAF														
City of Columbia - Sewer	No	UAF														
City of Columbia - Water	No	UAF														
Richland County Utilities - Sewer		NCL														
SCE&G - Distribution	No	UAF														
SCE&G Gas	No	UAF														
Spirit Communications	No	NCL														
TWC/Spectrum (Now Charter)	No	NCL														
									220,680		220,680					-220,68
281 - Pineview Rd Improvements	_															
AT&T-D		NCL														
AT&T-D	No	NCL														
	No															
CenturyLink	No	NCF														
Charter/ TWC/ Spectrum	No	NCL							444.660	111.000	220.220					220.22
City of Columbia - Sewer	N								114,669							-229,33
City of Columbia - Water	Yes	UAF							1,780,447	1,780,447	3,560,895					-3,560,89
Level 3/ CenturyLink	No	NCL														
MCI	No	NCL														2 550 00
SCE&G - Distribution	Yes	UAF							2,550,000		2,550,000					-2,550,00
SCE&G - Transmission	Yes	UAF														
SCE&G Gas	No	NCL														
Spirit Communications	No	NCL								1 005 110	6 2 4 9 2 2 2					C 240 22
									4,445,116	1,895,116	6,340,233					-6,340,23
180 - Polo Rd Sidewalk (Mallet H	ill Rd to Alpin	e Rd)														
% CE Place Holder									131,418		131,418					-131,41
AT&T-D	Yes	NCL														
City of Columbia - Water	Yes	UAF														
East Richland County Public		NCF														
Servce District (ERCPSD)																

		For	m/Letter Sta	atus	Relocat	ion Status		Baseline Co	st Estimate			Forecast/F	ctual Cost		
Prior Rights	*Form Type	To Utility	Final Form Utility	Form to County	Start	Complete	DOT	County	Utility	Total	DOT	County	Utility	Total	Variance
No	NCF														
No	UAF														
Yes	UAF												8,556	8,556	8,55
No	NCL														
No	NCL														
								131,418		131,418			8,556	8,556	-122,86
								800,000		800,000					-800,00
Yes	UAF														
Yes	UAF														
Yes	UAF														
								800,000		800,000					-800,00
ercival Rd. Inte	ersection														
								115,903		115,903					-115,90
No	NCL														
								115,903		115,903					-115,90
No	NCL							495,000		495,000					-495,00
No	NCL														
No	NCL														
								1,045,000	1,045,000	2,090,000					-2,090,00
Yes	UAF							4,427,500	3,932,500	8,360,000					-8,360,00
No	UAF														
No	NCL														
No	NCL														
Yes	UAF														
Yes	UAF	08/09/17						1,350,250	1,350,250	2,700,500					-2,700,50
									. , -	. , -					
No	NCL							515,650	1,749,000	2,264,650					-2,264,65
No									, .,	, ,					, ,,
No	NCL														
								7,833.400	8,076.750	15,910.150					-15,910,15
								.,230,.30	,,,,	.,					,50,10
e 1															
No	NCL		07/24/15		02/01/16	6 03/01/16									
	No No No No No No No Yes Yes Yes Yes Yes Yes Yes No No	No NCF No UAF Yes UAF No NCL No NCL Yes UAF No NCL No NCL N	Prior Rights*Form TypeTo UtilityNoNCFNoUAFYesUAFNoNCLNoNCLNoNCLYesUAFYesUAFYesUAFYesUAFYesUAFYesUAFYesUAFNoNCLYesUAFNoNCLN	Prior Rights*Form TypeTo UtilityFinal Form UtilityNoNCF	Prior Rights*Form TypeTo UtilityFinal Form UtilityForm to CountyNoNCFNoUAFYesUAFNoNCLNoNCLNoNCLYesUAFYesUAFYesUAFYesUAFYesUAFNoNCLNoNCLNoNCLNoNCLNoNCLNoNCLNoNCLNoNCLNoNCLNoNCLNoNCLNoNCLNoNCLNoNCLNoNCLNoNCL- </td <td>Prior Rights*Form TypeTo UtilityFinal Form UtilityForm to CountyStartNoNCF<!--</td--><td>Prior Rights*Form TypeTo UtilityFinal Form UtilityForm to CountyStartCompleteNoNCFII<t< td=""><td>Prior Rights *Form Type No To Utility Final Form Utility Form to County Start Complete DOT No NCF Image: Start Complete DOT Image: Start Complete DOT No NCF Image: Start Image: Start</td><td>Prior Rights *Form Type No To Utility Final Form To County Start Complete DOT County No UAF</td><td>Prior Rights*Form Type to UtilityFond LutilityStart CountyCompleteDOTCountyUtilityNoNCF</td><td>Prior Rights*Form Type to UtilityTo UtilityForm to CountyStartCompleteDOTCountyUtilityTotalNoNCFII</td><td>Prior Right*Form Type tuilityTo UtilityFinal Form UtilityStartCompleteDOTCountyUtilityTotalDOTNoNCFII<</td><td>Prior Rights *Form Type Utility final Form Utility Form to County Start Complete DOT County Utility Total DOT County No NCF I</td><td>Prior Rights"Form Type D UtilityTo UtilityTo TotalDOTCountyUtilityNoNCF NoUAF UAFII<t< td=""><td>Prior RightFor TypeFor TypeFor</td></t<></td></t<></td></br></td>	Prior Rights*Form TypeTo UtilityFinal Form UtilityForm to 	Prior Rights*Form TypeTo UtilityFinal Form UtilityForm to CountyStartCompleteNoNCFII <t< td=""><td>Prior Rights *Form Type No To Utility Final Form Utility Form to County Start Complete DOT No NCF Image: Start Complete DOT Image: Start Complete DOT No NCF Image: Start Image: Start</td><td>Prior Rights *Form Type No To Utility Final Form To County Start Complete DOT County No UAF</td><td>Prior Rights*Form Type to UtilityFond LutilityStart CountyCompleteDOTCountyUtilityNoNCF</td><td>Prior Rights*Form Type to UtilityTo UtilityForm to CountyStartCompleteDOTCountyUtilityTotalNoNCFII</td><td>Prior Right*Form Type tuilityTo UtilityFinal Form UtilityStartCompleteDOTCountyUtilityTotalDOTNoNCFII<</td><td>Prior Rights *Form Type Utility final Form Utility Form to County Start Complete DOT County Utility Total DOT County No NCF I</td><td>Prior Rights"Form Type D UtilityTo UtilityTo TotalDOTCountyUtilityNoNCF NoUAF UAFII<t< td=""><td>Prior RightFor TypeFor TypeFor</td></t<></td></t<>	Prior Rights *Form Type No To Utility Final Form Utility Form to County Start Complete DOT No NCF Image: Start Complete DOT Image: Start Complete DOT No NCF Image: Start Image: Start	Prior Rights *Form Type No To Utility Final Form To County Start Complete DOT County No UAF	Prior Rights*Form Type to UtilityFond LutilityStart CountyCompleteDOTCountyUtilityNoNCF	Prior Rights*Form Type to UtilityTo UtilityForm to CountyStartCompleteDOTCountyUtilityTotalNoNCFII	Prior Right*Form Type tuilityTo UtilityFinal Form UtilityStartCompleteDOTCountyUtilityTotalDOTNoNCFII<	Prior Rights *Form Type Utility final Form Utility Form to County Start Complete DOT County Utility Total DOT County No NCF I	Prior Rights"Form Type D UtilityTo UtilityTo TotalDOTCountyUtilityNoNCF NoUAF UAFII <t< td=""><td>Prior RightFor TypeFor TypeFor</td></t<>	Prior RightFor TypeFor

				m/Letter St		Relocation	on Status		Baseline Cos	st Estimate			Forecast//	Actual Cost		
Name	Prior Rights	*Form Type	To Utility	Final Form Utility	Form to County	Start	Complete	DOT	County	Utility	Total	DOT	County	Utility	Total	Variance
AT&T-D	No	NCL		08/27/15	08/27/15	12/28/16	02/15/17									
City of Columbia - Water	Yes	UAF				02/15/17	05/31/17		212,654	281,890	494,544					-494,54
Level 3/ CenturyLink	No	NCL				01/25/17	02/15/17									
SCE&G - Distribution	Yes	UAF	08/14/15			11/16/16	01/25/17		142,094	17,476	159,570					-159,57
SCE&G - Transmission	Yes	UAF		08/13/15					3,400		3,400					-3,40
SCE&G Gas	No	NCF														
									358,148	299,366	657,514					-657,51
324 - Shop Road Extension Phase	2															
AT&T-D																
CenturyLink																
Charter/ TWC/ Spectrum																
City of Columbia - Sewer																
City of Columbia - Water																
CSX Traffic Fiber																
Dominion Carolina Gas																
Transmission																
Level 3/ CenturyLink																
MCI																
Richland County Utilities - Sewer																
SCE&G - Distribution																
SCE&G Gas																
SCE&G Gas High Pressure																
Spirit Communications																
									· · · ·							
589 - Sidewalk Package "S6" SCE&G - Distribution	Yes	UAF							6,015		6,015					-6,015
Seed - Distribution	103	UAI							6,015		6,015					-6,01
									0,015		0,015					-0,01.
318 - Southeast Richland Neighb	orhood Impro	vements														
AT&T-D	No	UAF														
CenturyLink	No	NCL														
Charter/ TWC/ Spectrum	No	NCL			02/07/18				86,900		86,900			86,900	86,900	
City of Columbia - Sewer		UAF							59,200	35,200	94,400					-94,400
City of Columbia - Sewer		NCL														
City of Columbia - Water	No	UAF							1,650	1,650	3,300					-3,300
Level 3/ CenturyLink	No	UAF														
Palmetto Net - Spirit	No	UAF														
SCE&G - Distribution	Yes	UAF	06/23/17						144,480	48,160	192,640					-192,64
SCE&G - Transmission	No	UAF														
SCE&G Gas	No	UAF														
Spirit Communications																
· ·									292,230	85.010	377,240			86,900	86,900	-290,34

				m/Letter Sta	atus	Relocat	ion Status		Baseline Cos	t Estimate			Forecast/A	ctual Cost		
Name	Prior Rights	*Form Type	To Utility	Final Form Utility	Form to County	Start	Complete	DOT	County	Utility	Total	DOT	County	Utility	Total	Variance
284 - Spears Creek Church Rd W	idening															
% CE Place Holder									2,400,000		2,400,000		3,225,000		3,225,000	825,00
AT&T-D		UAF							2,400,000		2,400,000		150,000		150,000	150,00
AT&T-D		UAI											130,000		150,000	150,00
Charter/ TWC/ Spectrum																
City of Columbia - Traffic Signal																
City of Columbia - Water													_			
Fairfield/Truvista																
Communications																
MCI													_			
NI America (Palmetto Utilities)																
Richland School District Two																
SCE&G - Distribution													_			
SCE&G Gas																
SCE&G Gas High Pressure									_							
SCLOO Gas High Flessure									2,400,000		2,400,000		3,375,000		3,375,000	975,00
									2,400,000		2,400,000		3,373,000		3,373,000	575,00
187 - Sunset Sidewalk (Elmhurst	Road to River	Drive)														
% CE Place Holder									114,965		114,965					-114,96
AT&T-D	No	NCL							11.1000	1,000						-1,00
City of Columbia - Sewer	No	NCL								2,000	2,000					2,00
City of Columbia - Water	No	NCL								85,000	85,000					-85,00
SCE&G - Distribution	No	NCL								15,000						-15,00
SCE&G Gas	No	NCL								25,000			_			-25,00
Spirit Communications	No	NCL								25,000	23,000		_			23,00
TWC/Spectrum (Now Charter)	No	NCL														
i we/spectrum (now charter)	110	NCL							114,965	126,000	240,965					-240,96
									114,505	120,000	240,505					240,50
144 - Three Rivers Greenway Ext	ension Ph. 1															
% CE Place Holder									5,000		5,000					-5,00
City of Columbia - Sewer	Yes	NCF							2,200		5,000					2,00
City of Columbia - Water	Yes	NCF							+							
Level 3/ CenturyLink	Yes	NCF							+							
Santee Cooper - Transmission	Yes	UAF							+							
SCE&G - Distribution	103								+							
SCE&G - Transmission	Yes	NCF							+							
	163	INCI							5,000		5,000					-5,00
									5,000		5,000					-3,00

CONSTRUCTION PROCUREMENT SUMMARY

Project Name

¹ 2014 Dirt Road Paving Package "A"	Dirt Road	Procurement 13-Mar-2014	-	Contract Amount /	Niation to	No Award
¹ 2014 Dirt Road Paving Package "B"	Dirt Road	31-Mar-2014	Lane Construction	1,066,720.61	10-Jun-2014	Complete
¹ 2014 Dirt Road Paving Package "C"	Dirt Road	1-May-2014	Eagle Construction	1,079,265.46	27-Jun-2014	Complete
¹ 2014 Dirt Road Paving Package "D"	Dirt Road	19-Jun-2014	Lane Construction	760,547.74	13-Aug-2014	Complete
2014 Dirt Road Paving Package "E"	Dirt Road	2-Oct-2014	C.R. Jackson, Inc.	494,521.47	22-Jan-2015	Complete
2014 Resurfacing Package "A"	Resurfacing	23-Oct-2014	Sloan Construction Company	966,171.65	23-Feb-2015	Complete
2014 Resurfacing Package "B"	Resurfacing	23-Oct-2014	Sloan Construction Company	1,204,393.90	12-Mar-2015	Complete
2014 Resurfacing Package "C"	Resurfacing	18-Dec-2014	Carolina Bridge Company, Inc.	1,182,876.63	1-Jun-2015	Complete
Innovista - Greene Street Ph 1	Special	18-Dec-2014	LAD Corp.	13,014,182.98	11-May-2015	Complete
Broad River Rd. and Rushmore Rd. Intersection	Intersection	8-May-2015	C.R. Jackson, Inc.	879,200.00	28-Sep-2015	Complete
Clemson Rd. and Rhame Rd./North Springs Rd.	Intersection	8-May-2015	C.R. Jackson, Inc.	2,660,860.00	28-Sep-2015	Complete
Farrow Rd. and Pisgah Church Rd. Intersection	Intersection	8-May-2015	C.R. Jackson, Inc.	1,469,740.00	28-Sep-2015	Complete
Kennerly Rd. and Coogler Rd./Steeple Ridge Rd.	Intersection	8-May-2015	C.R. Jackson, Inc.	1,971,536.50	28-Sep-2015	Complete
North Springs Rd. and Risdon Way Intersection	Intersection	8-May-2015	C.R. Jackson, Inc.	1,370,700.00	28-Sep-2015	Complete
Summit Pkwy and Summit Ridge Dr Intersection	Intersection	8-May-2015	C.R. Jackson, Inc.	1,049,104.94	28-Sep-2015	Complete
incoln Tunnel Greenway	Greenway	31-Jul-2015	AOS Specialty Contractors, Inc.	1,177,129.96	23-Nov-2015	Complete
2015 Dirt Road Paving Package "F" (Jouster St.)	Dirt Road	21-Oct-2015	Armstrong Contractors, LLC	127,504.15	21-Mar-2016	Complete
2015 Sidewalk Package "S1"	Sidewalk	23-Oct-2015	Armstrong Contractors, LLC	98,548.72	29-Feb-2016	Complete
2015 Sidewalk Package "S2"	Sidewalk	18-Nov-2015	CBD Inc.	148,257.31	28-Apr-2016	Complete
2016 Resurfacing Package "D"	Resurfacing	18-Nov-2015	-	-	-	No Award
2015 Sidewalk Package "S4"	Sidewalk	15-Dec-2015	Orion Construction Co.	69,797.69	2-May-2016	Complete
2016 Resurfacing Package "E"	Resurfacing	22-Jan-2016	-	-	-	No Award
2016 Resurfacing Package "F"	Resurfacing	22-Jan-2016	-	-	-	No Award
2016 Resurfacing Package "G"	Resurfacing	1-Mar-2016	-	-	-	No Award
2016 Resurfacing Package "H"	Resurfacing	1-Mar-2016	Lane Construction	\$5,730,297.39	13-Oct-2016	Complete
² Riverbanks Zoo Transportation-Related Projects 1	Special	-	Rodgers Builders, Inc.	2,976,495.00	-	Complete
³ Hardscrabble Road Widening	Widening	-	Palmetto Corp. of Conway, Inc.	29,860,800.00	-	Underway
North Main Street Widening	Widening	3-Jun-2016	-	-	-	No Award
Sidewalk Package "S5"	Sidewalk	19-Jul-2016	Armstrong Contractors, LLC	104,789.76	16-Jan-2017	Complete
Shop Road Extension Phase 1	Special	20-Jul-2016	McClam and Associates	25,963,674.40	12-Feb-2017	Complete
Bluff Road Widening Phase 1	Widening	8-Aug-2016	Cherokee, Inc.	5,594,406.93	5-Dec-2016	Complete
Sidewalk Package "S3"	Sidewalk	15-Aug-2016	Orion Construction Co.	252,931.80	30-Jan-2017	Complete
North Main Street Widening (re-advertise)	Widening	26-Sep-2016	L-J Incorporated	36,772,698.57	9-Feb-2017	Underway
Three Rivers Greenway	Greenway	13-Jan-2017	AOS Specialty Contractors, Inc.	\$6,208,832.86	24-Jul-2017	Underway

Project Name	Project Type	Procurement Advertisement	Contractor	Contract Amount / Estimate	Notice-to- Proceed Date	Construction Status
Resurfacing Package "I"	Resurfacing	8-Feb-2017	LCI-Lineberger Construction,	855,329.74	31-Jul-2017	Complete
Resurfacing Package "J"	Resurfacing	8-Feb-2017	LCI-Lineberger Construction,	452,081.83	31-Jul-2017	Complete
Resurfacing Package "K"	Resurfacing	8-Feb-2017	LCI-Lineberger Construction,	460,472.72	31-Jul-2017	Complete
Resurfacing Package "L"	Resurfacing	8-Feb-2017		-	-	No Award
Resurfacing Package "M"	Resurfacing	15-Feb-2017	C.R. Jackson, Inc.	2,758,180.42	24-Jul-2017	Complete
Transportation Improvement Contract 1	Multi	5-May-2017	Palmetto Corp. of Conway, Inc.	5,762,753.75	28-Aug-2017	Complete
Sidewalk Package "S7"	Sidewalk	13-Oct-2017	AOS Specialty Contractors, Inc.	179,688.91	15-Jun-2018	Complete
Resurfacing Package "N"	Resurfacing	14-Nov-2017	-	-	-	No Award
Candlewood Neighborhood Improvements Ph. 2	Neighborhood	15-Dec-2017	AOS Specialty Contractors, Inc.	403,880.48	15-Jun-2018	Complete
Pedestrian Intersection Improvements Projects	Ped Improvement	11-Apr-2018	-	-	-	No Award
Sidewalk Package "S6"	Sidewalk	11-Apr-2018	Armstrong Contractors, LLC	605,926.70	1-Oct-2018	Underway
Dirt Road Package "H"	Dirt Road	18-Apr-2018	McClam and Associates	897,491.25	1-Oct-2018	Underway
Dirt Road Package "G"	Dirt Road	19-Apr-2018	McClam and Associates	723,696.15	1-Oct-2018	Underway
Sidewalk Package "S8"	Sidewalk	9-May-2018	Corley Construction	102,040.62	1-Oct-2018	Complete
Resurfacing Package "O"	Resurfacing	11-May-2018	C.R. Jackson, Inc.	1,161,605.36	5-Sep-2018	Complete
Resurfacing Package "P"	Resurfacing	4-Jun-2018	Palmetto Corp. of Conway, Inc.	3,477,238.39	19-Nov-2018	Underway
Sidewalk Package "S9"	Sidewalk	1-Aug-2018	Orion Construction Co.	201,405.00	18-Mar-2019	Complete
Pedestrian Intersection Improvements (re-advertise)	Ped Improvement	29-Aug-2018	AOS Specialty Contractors, Inc.	697,886.48	15-Feb-2019	Complete
Candlewood Neighborhood Improvements Ph. 3	Neighborhood	17-Oct-2018	Corley Construction	\$719,845.00	18-Mar-2019	Underway
Clemson Road Widening	Widening	5-Nov-2018	C.R. Jackson, Inc.	\$10,265,200.30	28-Jan-2019	Underway
Broad River Neighborhood Improvements	Neighborhood	12-Dec-2018	Cherokee, Inc.	858,063.50	6-May-2019	Underway
Dirt Road Package "I"	Dirt Road	19-Dec-2018	R&T Grading, Inc.	952,811.84	1-May-2019	Underway
Southeast Richland Neighborhood Improvements	Neighborhood	18-Jan-2019	McClam and Associates	3,660,326.82	6-May-2019	Underway
Dirt Road Package "J"	Dirt Road	5-Mar-2019	Cherokee, Inc.	829,941.57	12-Aug-2019	Underway
Sidewalk Package "S11" (Harrison Rd and Polo Rd)	Sidewalk	16-Apr-2019	-	-	-	No Award
Resurfacing Package "Q"	Resurfacing	24-May-2019	Palmetto Corp. of Conway, Inc.	4,294,813.87	pending	pending
North Springs Rd and Harrington Rd Intersection	Intersection	12-Jun-2019	Palmetto Corp. of Conway, Inc.	960,931.00	pending	pending
Greene Street Phase II	Special	7-Aug-2019	Crowder Construction Company	16,046,190.35	pending	pending
Polo Rd Sidewalk (Mallet Hill Rd to Alpine Rd)	Sidewalk	tentative	pending	3,000,000.00	pending	pending
⁴ Harrison Road Sidewalk (Two Notch to Forest Dr.)	Sidewalk	tentative	pending	2,000,000.00	pending	pending
⁴ Garners Ferry Rd. and Harmon Rd. Intersection	Intersection	tentative	pending	700,000.00	pending	pending

Screaming Eagle Rd. and Percival Rd. Intersection	Intersection	tentative	pending	2,000,000.00	pending	pending
Project Name	Project Type	Procurement Advertisement	Contractor	Contract Amount / Estimate	Notice-to- Proceed Date	Construction Status
Clemson Rd Sidewalk (Longtown Rd to Two Notch)	Sidewalk	tentative	pending	250,000.00	pending	pending
Atlas Rd Widening	Widening	tentative	pending	25,000,000.00	pending	pending
Blythewood Rd Widening (Syrup Mill Road to I-77)	Widening	tentative	pending	8,000,000.00	pending	pending
^{,5} Dirt Road Paving Package "K" (4 roads)	Dirt Road	tentative	pending	2,000,000.00	pending	pending
^{,5} Resurfacing Package "R" (45 roads)	Resurfacing	tentative	pending	5,100,000.00	pending	pending
Decker/Woodfield Neighborhood - Faraway	Neighborhood	tentative	pending	400.000.00	pending	pending

¹ Project procured by Richland County.

² Project procured and managed by Riverbanks Zoo. Value in Contract Amount column is Richland Penny funding commitment to-date.

³ Project procured and managed by South Carolina Department of Transportation (SCDOT). Value in Contract Amount column is Richland Penny funding commitment to-date.

⁴ Projects prepared for advertisement prior to November 2019 have been included and shown as tentative awaiting County staff and/or County Council decision to advertise.

⁵ The number of roads in this Package are tentative. Estimated cost pending final package determination.